

NAAC – Cycle – 1		
AISHE: U-0967		
Criterion 4 I & LR		
KI 4.1	M 4.1.1	

Details of ICT enabled Classrooms, Smart Classroom and AV Step room- Main Building

Location	Room No.	Resource Type	Outside view	Inside view
Main Building, A Wing, Ground Floor	2	ICT enabled Smart Classroom	CLASS ROOM CHARLES ROOM CHAR	List 22, 288 427 - Long 70.7 F68355 111:55:2024.61 95 PM GMT-05-30 Note - Contract by GPS May Camera
Main Building, A Wing, Ground Floor	2A	ICT enabled Classroom	OZA CLASSROOM STATEMENT OF THE PROPERTY OF TH	Lat 22 88 ⁴ St. Co. 10 - 21 73 11 105 7 24 74, No. December 1998 Nov. Con. 10, 20 9 7 3 May Cimer

Registrar Atmiya University


Atmiya University, Rajkot-Gujarat-India



NAAC – Cycle – 1		
AISHE: U-0967		
Criterion 4 I & LR		
KI 4.1	M 4.1.1	

			<u> </u>
Main Building, A Wing, Ground Floor	3	ICT enabled Smart Classroom	CLASS ROOM SHATTEL STRETTEL GPS New Cummus Lint 22, 281703, Long 70, 761615 Lint 58, 2022 01:07 PM GMT-05:30 Note: Captured by GPS Map Camera









Page 2 of 98



NAAC – Cycle – 1		
AISHE: U-0967		
Criterion 4 I & LR		
KI 4.1	M 4.1.1	

Main Building, A Wing, Ground Floor	4A	ICT enabled Classroom	CLASS ROUM ACRES OF THE COMM A	
Main Building, A Wing, Ground Floor	5	ICT enabled Classroom	CLASSROOM Grade Grade Tribe Tribe	







NAAC – Cycle – 1 AISHE: U-0967		
Criterion 4 I & LR		
KI 4.1	M 4.1.1	

Main Building, A Wing, Ground Floor	6	ICT enabled Classroom	Committee of the second state of the second st





Main Building, A Wing, Ground Floor

ICT enabled Classroom





Registrar

Page 4 of 98



NAAC – Cycle – 1		
AISHE: U-0967 Criterion 4 I & LR		
KI 4.1	M 4.1.1	

Main Building, A Wing, Ground Floor	8A	ICT enabled Classroom	CLASSROOM CLASSROOM	Lat 22 281681, Long 70 768425 11/05/2024 12:17 PM GATT 05:50 Note: Coputed by GPS Map Cames
Main Building, A Wing, Ground Floor	9	ICT enabled Classroom	CLASS ROOM	

Registrar

Atmiya University
Rajkot
Atmiya University, Rajkot-Gujarat-India

Page **5** of **98**



NAAC – Cycle – 1			
AISHE: U-0967			
Criterion 4 I & LR			
KI 4.1	M 4.1.1		

Main Building, A Wing, Ground Floor	10	ICT enabled Classroom	Trade SME Sense of the state	
Main Building, A Wing, Ground Floor	12	ICT enabled Classroom	TOTAL STATE OF THE PARTY OF THE	







NAAC – Cycle – 1			
AISHE: U-0967			
Criterion 4 I & LR			
KI 4.1	M 4.1.1		

Main Building, A Wing, Ground Floor	13	ICT enabled Smart Classroom	13 CLASS ROOM	Lt 22 281658, Long 70 768794 11/06/2024 12:55 PM Cort 1-05-30 Note : Captured by GPS Map Comica
Main Building, A Wing, Ground Floor	15	ICT enabled Classroom	CLASS ROOM THE REAL CAMERS OFFE PRINCE Let 22.282200, Long 70.768411 11/06/2024 12:45 PM GMT-05:30 Note: Captured by GPS Map Camera	







NAAC – Cycle – 1		
AISHE: U-0967		
Criterion 4 I & LR		
KI 4.1	M 4.1.1	

Main Building, A Wing, Ground Floor	15A	ICT enabled Smart Classroom	Lat 22.282180, Long 70.768369 11/06/2024 12:46 PM GMT+05:30 Note: Captured by GPS Map Camera



Main
Building,
A Wing,
Ground
Floor

ICT enabled
Smart
Classroom









NAAC – Cycle – 1		
AISHE: U-0967		
Criterion 4	I & LR	
KI 4.1	M 4.1.1	

Main Building, A Wing, Ground Floor	16A	ICT enabled Smart Classroom	List 2-282217, Long 70.768460 11/06/2024 12-48 PM GMT+05:30 Note: Captured by GPS Map Camera



Main Building, ICT enabled A Wing, 17 Classroom Ground Floor






Registrar



NAAC – Cycle – 1 AISHE: U-0967	
Criterion 4	I & LR
KI 4.1	M 4.1.1

Main Building, A Wing, Ground Floor	19	ICT enabled Classroom	GPB May Commiss Lat 22.282259, Long 70.768524 11/06/2024 12:50 PM GMT-05:30 Note: Captured by GPS Map Camera











NAAC – Cycle – 1			
AISHE: U-0967			
Criterion 4 I & LR			
KI 4.1	M 4.1.1		

Main Building, B Wing, Ground Floor	21	ICT enabled Smart Classroom	
	ı		





Main Building, B Wing, Ground Floor

21A

ICT enabled Smart Classroom





Registrar
Atmiya University
Rajkot
Atmiya University, Rajkot-Gujarat-India

Page 11 of 98



NAAC – Cycle – 1			
AISHE: U-0967			
Criterion 4 I & LR			
KI 4.1	M 4.1.1		

Main Building, B Wing, Ground Floor	22	ICT enabled Smart Classroom	CLASS HOOM Third Const ties The state of	Lat 22.281658, (cop. 70.782784, 11.1062024 12.25 PM GMT-05.30) Note: Custured by GPS May Cimigs
Main Building, B Wing, Ground Floor	22A	ICT enabled Smart Classroom	CLASSROOM GPS Map Camera Lat 22.281682, Long 70.768529 11/06/2024 12:55 PM GMT+05:30 Note: Captured by GPS Map Carriera	Lu 22 282756, Long 70 788511 1106/2024 17-2 PM GMT-05-30 Note: Carbured by GPS May Camera







NAAC – Cycle – 1 AISHE: U-0967		
Criterion 4 I & LR		
KI 4.1	M 4.1.1	

Main Building, B Wing, Ground Floor	23	ICT enabled Smart Classroom	CLASS ROOM ADMIT CHAST ROOM CONTROL OF Map Carners CHAST CARNERS CHAST CARNERS CHAST CARNERS CA



Main Building, B Wing, Ground Floor

51 ICT enabled Classroom





Registrar
Atmiya University
Rajkot
Atmiya University, Rajkot-Gujarat-India

Page 13 of 98



NAAC – Cycle – 1			
AISHE: U-0967			
Criterion 4 I & LR			
KI 4.1	M 4.1.1		

Main Building, B Wing, Ground Floor	55	ICT enabled Classroom	Rajkot, Gujarat, India Atmiya University, Yogidham Gurukul, Kalavad Road, Rajkot, Gujarat 360005, India Lat 22_281673* Long 70.788178* 18/04/24 02:11 PM GMT +05:30	Rajkot, Gujarat, India Atmya University, Yogidham Gurukul, Kalavad Road, Rajkot, Gujarat 360005, India Lat 22,281673* Long 70.788178* 16/04/24 02:13 PM GMT +05:30
Main Building, A Wing, 1st Floor	101	ICT enabled AV Step Room	Rajkot, Gujarat, India Satyasai Hospital Road, Nana Mauva, Rajkot, 360005, Gujarat, India Lat 22,281798, Long 70,768623 Lat 22,281798, Long 70,768623 Note: Captured by GPS Map Camera	Rajkot, Gujarat, India Suryusi Hoyolari Bundi Mane, Rajot, Suryusi Hoyolari Bundi Mane, Rajot, Suryusi Hoyolari Bundi Hoyolari







NAAC – Cycle – 1				
AISHE: U-0967				
Criterion 4 I & LR				
KI 4.1 M 4.1.1				

Main Building, A Wing, 1st Floor	102	ICT enabled AV Step Room	Rajkot, Gujarat, India Solvasi Maro Maron, Rajkot, Solvosi Mongati Rosa, Maro Maron, Rajkot, Solvosi, Gujariz India Lut 2/28/1786 (Long 7/17866/22) Trifo((2024 12/23 Mt GMT-05/30) Note: Captured by GPS Mayo Cunena	Rajkot, Gujarat, India Salvani Hought Road, Neu Movor, Rajout, 590055, Gugar, India Lut 22281798, Long 107/5023 Indio Cyptured by GRS Map Canera Note: Coptured by GRS Map Canera
Main Building, A Wing, 1st Floor	102A	ICT enabled Classroom	Rajkot, Gujarat, India Satyasai Hospital Read, Nana Mauva, Rajkot, 360006, Gujarat, India Satyasai Hospital Read, Nana Mauva, Rajkot, 141 29 20 19 39, Navigo Cert 19:30 Note: Captured by GPS Map Certers	Rajkof, Gujaraf, India Seleman Housett Ricks, Natus Marco, Rajoct, 100056, Gujaraf, India Lut 22 2417786, Luton 270 766623 Note: Captured by GPS Marc, Camera Note: Captured by GPS Marc, Camera







NAAC – Cycle – 1				
AISHE: U-0967				
Criterion 4 I & LR				
KI 4.1	M 4.1.1			

Main Building, A Wing, 1st Floor	103	ICT enabled Classroom	Rajkot, Gujarat, India Salyasai Hospital Road, Nana Marva, Rajkot, 360005, Gujarat, India Lat 22:81738, Long 20:50823 Lat 22:81738, Long 20:50830 Note: Captured by GPS Map Camera	Raj kot, Gujarat, India Siya pai kongta ingo, Han Maura, Rajeu, 1,500,56, Gujarat, India List 2,241736, Luniy 71,0 Rept 1, 1110(2)(2041, 2247 Kort 1, dis 2) 1,10(2)(2041, 2247
Main Building, A Wing, 1st Floor	104	ICT enabled Classroom	Rajkot, Gujarat, India Satyasai Hospital Road, Nana Mauva, Rajkot, 360005, Gujarat, India Lat 22, 281798, Long 70.768623 11/06/2024 12:20 PM GMT+ 05:30 Note: Captured by GPS Map Camera	Rajkot, Gujarat, India Sajosa Hoogiti Rosot, Nan Mario, Rajot, Sajotos, Gujary (1969) Lin Z. 281786, Long 170 1892 Lin Z. 281786, Lo







NAAC – Cycle – 1 AISHE: U-0967			
Criterion 4 I & LR			
KI 4.1	M 4.1.1		

Main Building, A Wing, 1st Floor	104A	ICT enabled Classroom	Rajkot, Gujarat, India Satyasai Hospital Road, Nana Mauva, Rajkot, 360005, Gujarat, India Lat 22:281962, Long 70.768178 L1/06/2024 12:20 PM GMT-05:30 Note: Captured by GPS Map Carnera	
Main Building, A Wing, 1st Floor	105	ICT enabled Classroom	Rajkot, Gujarat, India Selvesa Houside Read, Hans Mexor Rajot, SSIOS, Gujarat, India List 22, 19192, Long 102 1933 11-103, Cord 21-19 50 (647-105) 50 1808 : Captured by OFS Map Camera	Rajkot, Gujarat, India Salvasi Hospita Rado, Nava Mazov, Rajkot, S80005, Gajerat, India Lut 22 289173, Lenny 70 788111 111167/0708 12576 Mont - 10-500 Monte - Claphared by GFS Monte - Claphared by







NAAC – Cycle – 1 AISHE: U-0967				
Criterion 4 I & LR				
KI 4.1	M 4.1.1			

Main Building, A Wing, 1st Floor	106A	ICT enabled Classroom	Rajkot, Gujarat, India Satyasai Hospital Road, Nana Mauva, Rajkot, 160000, Gujarat, India Lui 22, 22, 281886, Leitum GMT 105:10 Niste: Capturad by GPS Map Curnera	Rajkot, Gujarat, India Survas Hospital finos, Itana Masur, Rajot, 36000, Copiert, India 36000, Copiert, India 36000, Copiert, India 36000, Copiert, Rajot, India 36000, Copiert, Rajot, India 36000, Copiert, Rajot, India 36000, Copiert, Rajot, India 36000, Copiert,
Main Building, A Wing, 1st Floor	107	ICT enabled Classroom	Rajkot, Gujarat, India Satyasai Haspital Road, Naria Mariva, Rajkot, 360005, Gujarat, India 117,002,024, 12:38 PM GMT 109:30 Note: Captured by GP's Map Camera	Rajkot, Gujarat, India Sityusai Mosot Rasa, Nako Maeva, Rajkot, 90005, Gujara, India Luz 22,20113, Lung 30,768811 India 2000 St.





NAAC – Cycle – 1		
AISHE: U-0967		
Criterion 4	I & LR	
KI 4.1	M 4.1.1	

Main Building, A Wing, 1st Floor	108	ICT enabled Classroom	Rajkot, Gujarat, India Satyusat Fraerital Road, Nana Mauva, Rajkot, 160005, Gujarat, India Satyusat Fraerital Road, Nana Mauva, Rajkot, 160005, Gujarat, India Lat 22, 22, 218,438, Long Par 4, 247, 267, 207, 208, 208, Noto: Coptured by GPS Map Cornera	Rajkot, Gujarat, India Skyrasa Hosoba (Fisor, Nam Maria Pajot, Spotos, Gunar Tuda Barra
Main Building, A Wing, 1st Floor	110	ICT enabled Classroom	Rajkot, Gujarat, India Satyasai Hospital Road, Naria Mauva, Rajkot, 350005, Gujarat, India 251, 100, 200, 200, 200, 200, 200, 200, 20	Figikol, Gujara L, India Saypai Houputi Fibu, Harin Maovi, Rajot, 80005, Gujara, Vula Lut 22, 2817/0, Luty 70, Rastla Hittiocy 20, 2819 Houputi Fibu, Reta: Captured by GPS Map Canaira







NAAC – Cycle – 1			
AISHE: U-0967			
Criterion 4 I & LR			
KI 4.1	M 4.1.1		

Main Building, A Wing, 1st Floor	111	ICT enabled Classroom	Rajkot, Gujarat, India Salyssai Hospital Road, Nana Mauva, Rajkot, 36000s, Gujarat, India Jacobs, Gujarat, India J	
Main Building, A Wing, 1st Floor	113	ICT enabled Smart Classroom	Rajkot, Gujarat, India Satyasai Hospital Road, Nana Mauva, Rajkot, 360005, cujast, India Satyasai Hospital Road, Nana Mauva, Rajkot, 360005, cujast, India Satyasai Hospital Road, Nana Mauva, Rajkot, 360005, cujast, India Satyasai Hospital Road, Nana Mauva, Rajkot, 360005, cujast, India Satyasai Hospital Road, Nana Mauva, Rajkot, 360005, cujast, India	Rajko, Gujarat, India Satyari Hookal Rood, Nan Mason, Riikot, 350005, Gujarat, India Lut 22 3817-05, Lony 70, 763895 Holes-Captured by GPS Map Carriera Holes-Captured by GPS Map Carriera





NAAC – Cycle – 1 AISHE: U-0967		
Criterion 4	I & LR	
KI 4.1	M 4.1.1	

Main Building, A Wing, 1st Floor	113A	ICT enabled Smart Classroom	Rajkot, Gujarat, India Satyasai Hospital Road, Nana Mauva, Rajkot, 36000s, Gujarat, India 36000s, Gujarat, India Noto: Capitured by GPS Map Camera	Rajkof, Gujarat, India Separativoscia Risk, Alam Marvin, Raject, 20005, Gujari, busia Lift 22 2817-09, Livon 70; Rolling 3 Rollin Captured by GPS Mary Curvina Rollin Captured by GPS Mary Curvina
Main Building, A Wing, 1st Floor	114	ICT enabled Smart Classroom	Rajkot, Gujarat, India Salyanat Hospital Road, Nana Matou, Rajkot, Lot 22:28 Bals, Long 70:768277 11/06/2024 12:38 PM GMT-07-30 Note: Captured by GPS Map Cattura	Rajkot, Gujarat, India Stypisai Hopote Rosol, Nana Maura, Rajkot, 1900S, Gujarat, India Sura 2 2 28 1920, Juny 7 0 7 680957 11 06 2024 12 20 644 CMT-05 30 Nate: Captured by GES Many Camera







NAAC – Cycle – 1		
AISHE: U-0967		
Criterion 4	I & LR	
KI 4.1	M 4.1.1	

Main Building, A Wing, 1st Floor	115	ICT enabled Smart Classroom	Rajkot, Gujarat, India Satyasai Hospital Road, Nana Manya, Rajkot, Jeooos, Gujarat, India Jeooos, Gujarat, India Josoos, Gujarat, India Nana Manya, Rajkot, Josoos, Gujarat, India Nose: Captured by GPS Map Camera	Rajkot, Gujarat, India Setpari Hoyalit Flox, Nasa Maron, Rajkot, N0005, Gujara, India La 22 31740 j. Long 72 Nedit Hig. 30 Note: Cuptured by GPS Mary Camera
Main Building, A Wing, 1st Floor	116	ICT enabled Smart Classroom	Rajkot, Gujarat, India Satyasai Hospital Road, Nana Mauva, Rajkot, 30005. Gujarat, India 7, 11706/2024 19:39 PM GMT-05:30 Note: Captured by GPS Map Camera	







NAAC – Cycle – 1 AISHE: U-0967			
Criterion 4 I & LR			
KI 4.1	M 4.1.1		

Main Building, A Wing, 1st Floor	117	ICT enabled Smart Classroom	Rajkot, Gujarat, India Satyasai Hospital Road, Nana Mauva, Rajkot, 36000s, Gujarat, India Lai 22, 20, 242, 2, 31 PM GMT-93-30 Note: Captured by GPS Map Camera	Rajkot, Gujarat, India Signaya Heopita Rajou, Anna Marvo, Rajvot, 3800,55 (quinz, holia Lut 22 2814 (k. Long 7 th 7838) 5 Holico (2014 2237 M Add 146 30) Rote: Captured by GPS Mary Comesi
Main Building, A Wing, 1st Floor	118	ICT enabled Smart Classroom	Rajkot, Gujarat, India Satyasai Hospital Road, Nana Mauva, Rajkot, 360005, Gujarat, India 1100005, Gujarat, India 1110007002412.3 PM GMT-105.30 Note: Captured by GPS Map Camera	Rajkot, Gujarat, India Stravia Hoverin Reus, Nava Mason, Rajest, 30003, Gujarat, India La 22 19807, Cusy 70: 70: 8059 Tillo 2000 Capetric Stravia Stravia Godon La 22 19807 (cusy 70: 70: 70: 70: 70: 70: 70: 70: 70: 70:







NAAC – Cycle – 1 AISHE: U-0967			
Criterion 4 I & LR			
KI 4.1	M 4.1.1		

Main Building, A Wing, 1st Floor	120	ICT enabled Smart Classroom	Rajkot, Gujarat, India Satyasai Hospitai Road, Nana Mauva, Rajkot, 360009, Gujarat, India Lat 22/20132, Lordy CoMT-99,30 Note: Captured by GPS Map Carnera	Rajkot, Gujarat, India Selvenia Resoluti Rad, Hea Meno, Rajkot, 80005, Gujarat, India Selvenia Resoluti Rad, Hea Meno, Rajkot, 80005, Gujarat, India Selvenia Resoluti Rad, Hea Meno, Rajkot, 11 (2) (2) 11 (2) 12 (2) 13 (2) (2) (2) (2) (2) (2) (2) (2) (2) (2)
Main Building, A Wing, 1st Floor	121	ICT enabled Smart Classroom	Rajkot, Gujarat, India Satyasai Hospital Road, Nana Mauva, Rajkot, 360005, Gujarat, India 11/06/2024 12:31 PM GMT-105:30 Note: Captured by GPS Map Camera	Piajkor, Guarat, India Satyrain Horoita Rook, Nava Mauro, Rajkot, 38005, Gajata, Horia Luc 22 23174, Gay 70, 78 8899 11/10/27/224 12-23 344 Gart 49-5 30 Note: Captured by GPS May Camera





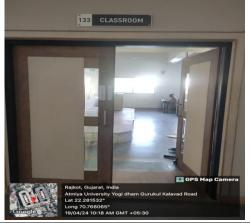


NAAC – Cycle – 1		
AISHE: U-0967		
Criterion 4	I & LR	
KI 4.1	M 4.1.1	

Main Building, A Wing, 1st Floor	122	ICT enabled Smart Classroom	Rajkot, Gujarat, India Satyakai Hospital Road, Nana Mauva, Rajkot, 3atyakai Hospital Road, Nana Mauva, Nana Mauva, Nana Mauva, Nana Mauva, Nana Mauva, Nan
			133 CLASSROOM



Main Building, ICT enabled 133 B Wing, Classroom 1st Floor







NAAC – Cycle – 1 AISHE: U-0967	
Criterion 4	I & LR
KI 4.1	M 4.1.1

Main Building, B Wing, 1st Floor	134	ICT enabled Classroom	Rejhot, Quiarat, India Atmiya University Yogi dham Gurukul Kalavad Road Lat 22.281532* Long 70.780808* 19/04/24 10:19 AM GMT +08:30	Rajkot, Gujarat, India Atmiya University Yogi dham Gurukul Kalavad Road Lat 22.281532* Long 70.768065* 19/04/24 10:20 AM GMT +05:30
Main Building, B Wing, 1st Floor	135	ICT enabled Classroom	Rejitot, Oularat, India Anniya Universita, Yogi dham Gurukul Kalavad Road Let 22-281532* Long 37-8806* 10/04/24 10:20 AM GMT +08:30	Rajkot, Gujerat, India Atmiya University Yogi dham Gurukul Kalavad Road Lat 22.281532* Long 70.768065* 19/04/24 10:22 AM GMT +05:30





NAAC – Cycle – 1		
AISHE:	U-0967	
Criterion 4	I & LR	

M 4.1.1

KI 4.1

Main Building, B Wing, 1st Floor	136	ICT enabled Classroom	Rajkot, Gujarat, India Atmiya University Yogi dham Gurukul Kalavad Road Lat 2.281532 Long 70.780608* 19/04/24 10:23 AM GMT +05:30	Rajkot, Gujarat, India Atmiya University Yogi dham Gurukul Kalavad Road Lat 22.281532* Long 70.768065* 19/04/24 10:23 AM GMT +05:30
Main Building, B Wing, 1st Floor	138	ICT enabled Classroom	Rajkot, Gujarat, India Armiya University Yogi dham Gurukul Kalavad Road Lat 22.281532 Long 20.780605* 19/04/24 10:25 AM GMT +05:30	Rajkot, Gujarat, India Atmiya University Yogi dham Gurukul Kalavad Road Lat 22.281532* Long 70.768065* 19/04/24 10:26 AM GMT +05:30

Registrar

Atmiya University

Atmiya University, Rajkot-Gujarat-India

Rajkot





NAAC – Cycle – 1		
AISHE: U-0967		
Criterion 4 I & LR		
KI 4.1	M 4.1.1	

Main Building, B Wing, 1st Floor	140	ICT enabled Classroom	Rajkot, Gujarat, India Armiya University Yogi dham Gurukul Kalavad Road Lat 22.281532* Long 70.780605* 19/04/24 10:27 AM GMT +05:30	Rajkot, Gujarat, India Atmiya University Yogi dham Gurukul Kalavad Road Lat 22.281532* Long 70.768065* 19/04/24 10:27 AM GMT +05:30
Main Building, B Wing, 1st Floor	141	ICT enabled Classroom	Rajkot, Gujarat, India Atmiya University Yogi dham Gurukul Kalavad Road Let 22.2815.32* Long 70.78065* 19/04/24 10:28 AM GMT +05:30	Rajkot, Gujarat, India Atmiya University Yogi dham Gurukul Kalavad Road Lat 22.281532* Long 70.788065* 19/04/24 10:28 AM GMT +05:30







NAAC – Cycle – 1			
AISHE: U-0967			
Criterion 4 I & LR			
KI 4.1	M 4.1.1		

Main Building, B Wing, 1st Floor	143	ICT enabled AV Step Room	Rajkot, Gujarat, India Almys University, Yogidham Gurukul, kalayad road, Rajkot, Gujarat 360005, India Lat 22.28159* Long 70.767584* 24/04/24 12:02 PM GMT +05:30	Rajkot, Gujarat, India Atmiya University Yogi dham Gurukul Kalavad Road Lat 22.281532* Long 70.788085* 19(04/24 10:34 AM GMT +05:30
Main Building, B Wing, 1st Floor	144	ICT enabled Classroom	Rejbot, Gujarat, India Atmiye University Yogi dham Gurukul Kalavad Road Latt 22-281532* Long 27-289068* 19/04/24 10:29 AM GMT +08:30	Rajkot, Gujarat, India Atmiya University Yogi dham Gurukul Kalavad Road Lat 22.281532* Long 70.768065* 19/04/24 10:30 AM GMT +05:30







NAAC – Cycle – 1	
AISHE: U-0967	
	Ξ

Criterion 4 I & LR

KI 4.1 M 4.1.1

Main Building, B Wing, 1st Floor	145	ICT enabled Classroom	Rojtot, Gujarat, India Almiya University Yogi dham Qurukul Kalavad Road
			Rajkot, Gujarat, India
			146 CLASS ROOM



Main
Building,
B Wing,
1st Floor

ICT enabled
Classroom





Registrar
Atmiya University
Rajkot
Atmiya University, Rajkot-Gujarat-India

Pajkol *



NAAC – Cycle – 1 AISHE: U-0967		
Criterion 4	I & LR	
KI 4.1	M 4.1.1	

Main Building, B Wing, 1st Floor	147	ICT enabled Classroom	Rajkot, Gujarat, India Ambya University Yogi dham Gurukul Kalavad Road Lat 22.201532* Long 07.68068* 19/04/24 10:31 AM GMT +05:30	Rajkot, Gujarat, India Atmiya University Yogi dham Gurukul Kalavad Road Lat 22.281532* Long 70.768065* 19/04/24 10:32 AM GMT +05:30
Main Building, B Wing, 1st Floor	148	ICT enabled Classroom	Rajkot, Gujarat, India Armiya University Yogi dham Gurukul Kalavad Road Lat 22.281832* Long 70.768068* 19/04/24 10:32 AM GMT +06:30	Rajkot, Gujarat, India Atmiya University Yogi dham Gurukul Kalavad Road Lat 22.281532° Long 70.768065° 19/04/24 10:33 AM GMT +05:30







NAAC – Cycle – 1				
AISHE: U-0967				
Criterion 4 I & LR				
KI 4.1	M 4.1.1			

Main Building, B Wing, 1st Floor	149	ICT enabled Classroom	Rajkot, Gujarat, India Almiya University Yogi dham Gurukul Kalavad Road Lat 22.281532* Long 70.78006* 10/04/24 10:33 AM GMT +05:30	Rajkot, Gujarat, India Atmiya University Yogi dham Gurukul Kalavad Road Lat 22.281532* Long 70.768065* 19/04/24 10:33 AM GMT +05:30
Main Building, B Wing, 1st Floor	150	ICT enabled AV Step Room	Rajkot, Gujarat, India Atmys University Yogi dham Gurukul Kalavad Road Lat 22.281532* Long 07.08006* 10/04/24 10:34 AM GMT +05:30	Rajkot, Gujarat, India Atmiya University Yogi dham Gurukul Kalavad Road Lat 22.281532* Long 70.788065* 19/04/24 10:34 AM GMT +05:30





NAAC – Cycle – 1		
AISHE: U-0967		
Criterion 4	I & LR	

M 4.1.1

KI 4.1

Main Building, A Wing, 2nd Floor	201	ICT enabled AV Step Room	Rajkot, Gujarat, India 3-88, Satya Sai Hospital Rd, Maruti Nagar, Nana Mava, Rajkot, Gujarat 360005, India Lat 22.282047* Long 70.788512* 24/105/24 0112 PM GMT +05:30	Rajkot, Gujarat, India 3-86, Satya Sai Hospital Rd, Maruti Nagar, Nana Mava, Rajkot, Gujarat 360005, India Lat 22.281378* Long 70.768403* 24/05/24 12:56 PM GMT +05:30
Main Building, A Wing, 2nd Floor	202	ICT enabled Classroom	Rajkot, Gujarat, India 70,19+M6X, Maruti Napar, Nana Mava, Rajkot, Gujarat 360005, India Lat 22,281618* Long 70.768311* 24/05/24 12:57 PM GMT +05:30	Rajkot, Gujarat, India 70.J9+M6X, Maruti Nagar, Nana Mava, Rajkot, Gujarat 360005, India Lat 22.281618* Long 70.768311* 24/05/24 12:57 PM GMT +05:30





NAAC – Cycle – 1		
AISHE: U-0967		
Criterion 4	I & LR	
KI 4.1	M 4.1.1	

Main Building, A Wing, 2nd Floor	203	ICT enabled Classroom	Rajkot, Gujarat, India 70.J9+M6X, Maruti Nagar, Nana Mava, Rajkot, Gujarat 360005, India Lat 22.281756° Long 70.768311° 24/05/24 12:58 PM GMT +05:30	Rajkot, Gujarat, India 7QJ9+M6X, Maruti Nagar, Nana Mava, Rajkot, Gujarat 360005, India Lat 22.281718* Long 70.768329* 24/05/24 12:58 PM GMT +05:30
Main Building, A Wing, 2nd Floor	204	ICT enabled Classroom	Rajkot, Gujarat, India 70.J9+M6X, Maruti Nagar, Nana Mava, Rajkot, Gujarat 360005, India Lat 22.281772* Long 70.76828* 24/05/24 12:59 PM GMT +05:30	Rajkot, Gujarat, India 70,19+MSX, Maruti Nagar, Nana Mava, Rajkot, Gujarat 360005, India Lat 22.281772* Long 70.76828* 24/05/24 12:59 PM GMT +05:30





NAAC – Cycle – 1		
AISHE: U-0967		
Criterion 4	I & LR	
KI 4.1	M 4.1.1	

Main Building, A Wing, 2nd Floor	205	ICT enabled AV Step Room	Rajkot, Gujarat, India 70/9+MSv, Maruth Najar, Nana Mava, Rajkot, Gujarat 380005, India Lat 22.281772* Long 70/78828* 24/05/24 01:00 PM GMT +05:30	Rajkot, Gujarat, India 7/2/19+M6X, Maruti Nagar, Nana Mava, Rajkot, Gujarat 360005, India Lat 22.281722 Long 70.76828* 24/05/24 01:00 PM GMT +05:30
Main Building, A Wing, 2nd Floor	206	ICT enabled Classroom	Rajkot, Gujarat, India 70,19-M6X, Maruti Nagar, Nana Mava, Rajkot, Gujarat 360005, India Lat 22.281853* Long 70.768302* 24/05/24 01:01 PM GMT +05:30	Rajkot, Gujarat, India 3-88, Satya Sai Hospital Rd, Maruti Nagar, Nana Mava, Rajkot, Gujarat 360005, India Lat 22.28201* Long 70.768318* 24/05/24 01:01 PM GMT +05:30





NAAC – Cycle – 1				
AISHE: U-0967				
Criterion 4 I & LR				
KI 4.1	M 4.1.1			

Main Building, A Wing, 2nd Floor	207	ICT enabled Classroom	Rajkot, Gujarat, India 7Q.99+M6X, Maruti Nagar, Nana Mava, Rajkot, Gujarat 380005, India Lat 22.281809* Long 70.788287* 24/05/24 01:03 PM GMT +05:30	Rajkot, Gujarat, India 7QJ9+MeX, Maruti Nagar, Nana Mava, Rajkot, Gujarat 360005, India Lat 22.281809* Long 70.788297* 24/05/24 01:03 PM GMT +05:30
Main Building, A Wing, 2nd Floor	208	ICT enabled Classroom	Rajkot, Gujarat, India 70,19+M6X, Maruti Nagar, Nana Mava, Rajkot, Gujarat 360005, India Lat 22.2821* Long 70.78821* 24/05/24 01:04 PM GMT +05:30	Rajkot, Gujarat, India 70.J9+M6X, Maruti Nagar, Nana Mava, Rajkot, Gujarat 360005, India Lat 22.2821* Long 70.76821* 24/05/24 01:04 PM GMT +05:30







NAAC – Cycle – 1				
AISHE: U-0967				
Criterion 4 I & LR				
KI 4.1	M 4.1.1			

Main Building, A Wing, 2nd Floor	211	ICT enabled Classroom	Rajkot, Gujarat, India 70.99-MBX, Maruti Nagar, Nana Mava, Rajkot, Gujarat 360005, India Lat 22.282045* Long 70.788184* 24/05/24 01:04 PM GMT +05:30	Rajkot, Gujarat, India 3-68, Satya Sai Hospital Rd, Maruti Nagar, Nana Mava, Rajkot, Gujarat 360005, India Lat 22:282061* Long 70:70:88261* 24/05/24 01:05 PM GMT +05:30
Main Building, A Wing, 2nd Floor	212	ICT enabled Classroom	Rajkot, Gujarat, India 3-68, Satya Sai Hospital Rd, Maruti Nagar, Nana Mava, Rajkot, Gujarat 380005, India Lat 22.282096* Long 70.788281* 24/105/24 01:05 PM GMT +05:30	Rajkot, Gujarat, India 70,J9+M6X, Maruti Nagar, Nana Mava, Rajkot, Gujarat 360005, India Lat 22.28205* Long 70.788216* 24/05/24 01:06 PM GMT +05:30







NAAC – Cycle – 1				
AISHE: U-0967				
Criterion 4 I & LR				
KI 4.1 M 4.1.1				

Main Building, A Wing, 2nd Floor	214	ICT enabled Classroom	Rajkot, Gujarat, India 3-88, Setya Sai Hospital Rd, Maruti Nagar, Nana Mava, Rajkot, Gujarat 360005, India latt 22.282/075* Long 70.788236* 24/05/24 01:06 PM GMT +05:30	Rajkot, Gujarat, India Atmiya College, Kalavad Road, Nandanavan Society, Ram Park, Rajkot, Gujarat 360005, India Lat 22.282927* Long 70.767746* 24/05/24 01:07 PM GMT +05:30
Main Building, A Wing, 2nd Floor	215	ICT enabled Classroom	Rajkot, Gujarat, India 3-88, Satya Sai Hospital Rd, Maruti Nagar, Nana Mava, Rajkot, Gujarat 360005, India Lat 22.232076* Long 70.7683922* 24/05/24 01:07 PM GMT +05:30	Rajkot, Gujarat, India 3-68, Satya Sah Hospital Rd, Maruti Nagar, Nana Mava, Rajkot, Gujarat 360005, India Lat 22.282076* Long 70.768322* 24/05/24 01:07 PM GMT +05:30

1.





NAAC – Cycle – 1
AISHE: U-0967

Criterion 4 I & LR

KI 4.1 M 4.1.1

Main Building, A Wing, 2nd Floor	216	ICT enabled Classroom	Rajkot, Gujarat, India 3-88, Satya Sai Hospital Rd, Maruti Nagar, Nana Mava, Rajkot, Gujarat 360005, India Lat 22.282024* Long 70.78842* 24/05/24 01:08 PM GMT +05:30	Rajkot, Gujarat, India 3-88, Satya Sai Hospital Rd, Maruti Nagar, Nana Mava, Rajkot, Gujarat 300005, India Lat 22.28/2024* Long 70.76842* 24/05/24 01:08 PM GMT +05:30
Main Building, A Wing, 2nd Floor	217	ICT enabled Classroom	Rajkot, Gujarat, India 3-88, Satya Sai Hospital Rd, Maruti Nagar, Nana Mava, Rajkot, Gujarat 360005, India Lat 22 282093* Long 70.783869* 24/05/24 02:31 PM GMT +05:30	Rajkot, Gujarat, India 3-88, Satya Sai Hospital Rd, Maruti Nagar, Nana Mava, Rajkot, Gujarat 360005, India Lat 22.282093* Long 70.768369* 24/05/24 02:31 PM GMT +05:30







NAAC – Cycle – 1		
AISHE: U-0967		
Criterion 4	I & LR	
KI 4.1	M 4.1.1	

Main Building, A Wing, 2nd Floor	218	ICT enabled Classroom	Rajkot, Gujarat, India 70,U-C-MIVF, Anantanagar, Rajkot, Gujarat 360005, India Lat 22,2817632 Long 70,7723544 24/05/24 02:32 PM GMT +05:30	Rajkot, Gujarat, India 3-88, Satya Sai Hospital Ro, Manuti Nagar, Nana Mava, Rajkot, Gujarat 360005, India Lat 22.282015* Long 70.768806* 24/105/24 02:32 PM GMT +05:30
Main Building, A Wing, 2nd Floor	219	ICT enabled Classroom	Rajkot, Gujarat, India 3-68, Satya Sai Hospital Rd, Maruti Nagar, Nana Mava, Rajkot, Gujarat 360005, India Lat 22:281949* Long 70:78852* 24/05/24 02:33 PM GMT +05:30	Rajkot, Gujarat, India B-als, Satya Srai Hospital Rd, Maruti Nagar, Nana Mava, Rajkot, Gujarat 360005, India Lat 22.281948* Long 70.76852* 24/05/24 02:33 PM GMT +05:30





NAAC – Cycle – 1 AISHE: U-0967		
Criterion 4	I & LR	
KI 4.1	M 4.1.1	

Main Building, A Wing, 2nd Floor	220	ICT enabled Classroom	Rajkot, Gujarat, India 3-88, Satya Sai Hospital Rd, Maruti Nagar, Nana Mava, Rajkot, Gujarat 360005, India Lat 22.281917* Long 70.786543* 24/105/24 02:34 PM GMT +05:30	Rajkot, Gujarat, India 3-66, Satya Sai Hospital Rd, Maruti Nagar, Nana Mava, Rajkot, Gujarat 360005, India Lat 22.291911* Long 70.768493* 24/05/24 02:34 PM GMT +05:30
Main Building, A Wing, 2nd Floor	221	ICT enabled Classroom	Rajkot, Gujarat, India 34-35-82, Re Number 7, R k Nagar, Vrindavan Society, Nana Mava, Rajkot, Giglarat 380005, India Lat 22-2798-22* Long 70,7960969* 28(05)24 02-48 PM GMT +05-30	Rajkot, Gujarat, India 34-33-82. Ra NUmber 7, R K Nagar, Vrindavan Society, Nana Mava, Rajkot, Gujarat 360005, India Lat 22.278862* Long 70.786808' Long 70.786808' Long 70.7869808' Long 70.7869







NAAC – Cycle – 1 AISHE: U-0967	
Criterion 4	I & LR
KI 4.1	M 4.1.1

Main Building, A Wing, 2nd Floor	228	ICT enabled Classroom	Rajkot, Gujarat, India 70,19+M6X, Maruti Nagar, Nana Mava, Rajkot, Gujarat 360005, India Lat 22,281574* Long 70,78837* 24/05/24 02:37 PM GMT +05:30	Rajkot, Gujarat, India 3-66, Satya Sai Hospital Rd, Maruti Negar, Nana Mava, Rajkot, Gujarat 360005, India Lat 22.281628* Long 70.768426* 24/05/24 02:37 PM GMT +05:30
Main Building, B Wing, 2nd Floor	236	ICT enabled Classroom	Rajkot, Gujarat, India Atmiya University, Yogidham Gurukul, Kalavad Road, Rajkot, Gujarat 380005, India Lat 22.281673* Long 70788178* 18/04/24 10:28 AM GMT +05:90	Rajkot, Gujarat, India Atmiya University, Yogidham Gurukul, Kalavad Road, Rajkot, Gujarat 360005, India Lat 22.281673* Long 70.768178* 18/04/24 10:28 AM GMT +05:30







NAAC – Cycle – 1			
AISHE: U-0967			
Criterion 4	I & LR		

M 4.1.1

KI 4.1

Main Building, B Wing, 2nd Floor	237	ICT enabled Classroom	Rajkot, Qujarat, India Atmiya University, Yogidham Gurukul, Kalavad Road, Rajkot, Qujarat 380005, India Lat 22_261673* Long 70.788178* 18/04/24 10:30 AM GMT +05:30	Rajkot, Gujarat, India Atmiya University, Yogidham Gurukul, Kalavad Road, Rajkot, Gujarat 380005, India Lat 22,281673* 18/04/24 10:31 AM GMT +05:30
Main Building, B Wing, 2nd Floor	238	ICT enabled Classroom	Rajkot, Gujarat, India Atmiya University, Yogidham Gurukul, Kalavad Road, Rajkot, Gujarat 860005, India Lat 22,261673* Long 70.788178* 18/04/24 10:31 AM GMT +05:30	Rajkot, Gujarat, India Atmiya University, Yogidham Gurukul, Kalavad Road, Rajkot, Gujarat 380005, India Lat 22,281673* Long 70/58178* 18/04/24 10:32 AM GMT +05:30





NAAC – Cycle – 1			
AISHE: U-0967			
Criterion 4 I & LR			
KI 4.1	M 4.1.1		

Main Building, B Wing, 2nd Floor	239	ICT enabled Classroom	Rajkot, Gujarat, India Atmiya University, Yogidham Gurukul, Kalavad Road, Rajkot, Gujarat 360005, India Latt 22.281673* Long 70.788179* 18(04)/24 10:32 AM GMT +05:90	Rajkot, Gujarat, India Atmiya University, Yogidham Gurukul, Kalavad Road, Rajkot, Gujarat 380005, India Lat 22.231673* Long 70.788179* 18/04/24 10:33 AM GMT +05:30
Main Building, B Wing, 2nd Floor	240	ICT enabled Classroom	Rajkot, Gujarat, India Atmiya University, Yogidham Gurukui, Kalavad Road, Rajkot, Gujarat 380005, India Lat 22.281673* Long 70.788179* 18/04/24 10:07 AM GMT +05:30	Rajkot, Gujarat, India Athiya India GPS Map Camera Athiya India GPS Map Camera Lat 22 281673* Long 70.768178* 18/04/24 10:07 AM GMT +05:30

Registrar





NAAC – Cycle – 1				
AISHE: U-0967				
Criterion 4 I & LR				
KI 4.1	M 4.1.1			

Main Building, B Wing, 2nd Floor	241	ICT enabled Classroom	Rajkot, Gujarat, India Atmiya University, Yogidham Gurukul, Kalavad Road, Rajkot, Gujarat 380005, India Lat 22.281673* Long 70.768178* 18/04/24 10:08 AM GMT +05:30	Rajkot, Gujarat, India Atmiya University, Yogidham Gurukul, Kalavad Road, Rajkot, Gujarat 360005, India Lat 22.281678* Long 70.768178* 18/04/24 10:08 AM GMT +05:30
Main Building, B Wing, 2nd Floor	242	ICT enabled Classroom	Rajkot, Gujarat, India Atmiya University, Yogidham Gurukul, Kalavad Road, Rajkot, Gujarat 360005, India Lat 22.281673* Lat 22.281673* 18/04/24 10-10 AM GMT +05:30	Rajkot, Gujarat, India Atmiya University, Yogidham Gurukul, Kalavad Road, Rajkot, Gujarat 360005, India Lat 22.281673* Long 70.768178* 18/04/24 10:09 AM GMT +05:30





NAAC – Cycle – 1 AISHE: U-0967			
Criterion 4 I & LR			
KI 4.1	M 4.1.1		

Main Building, B Wing, 2nd Floor	243	ICT enabled Classroom	Rajkot, Gujarat, India Atmiya University, Yogidham Gunukul, Kalavad Road, Rajkot, Gujarat 360005, India Lat 22.261673* Lat 22.261673* 18/04/24 10:11 AM GMT +05:30	Rajkot, Gujarat, India Atmiya University, Yogidham Gurukul, Kalavad Road, Rajkot, Gujarat 360005, India Lat 22.281673* Long 70/768178* 18/04/24 10:11 AM GMT +05:30
Main Building, B Wing, 2nd Floor	245	ICT enabled Classroom	Rajkot, Gujarat, India Atmiya University, Yogidham Gurukul, Kalavad Road, Rajkot, Gujarat 360005, India Lat 22,261673* Long 70.788178* 18/04/24 10:12 AM GMT +05:30	Rajkot, Gujarat, India Atmiya University, Yogidham Gurukul, Kalavad Road, Rajkot, Gujarat 360005, India Lat 22,281673* Long 70/768178* 18/04/24 10:13 AM GMT +05:30





NAAC – Cycle – 1 AISHE: U-0967			
Criterion 4 I & LR			
KI 4.1	M 4.1.1		

Main Building, B Wing, 2nd Floor	246	ICT enabled Classroom	Rajkot, Qujarat, India Atmiya University, Yogidham Gurukul, Kalavad Road, Rajkot, Gujarat 380005, India Lat 22_261673* Lat 22_261673* 18_104/24_10:13_AM_GMT + 05:30	Rajkot, Gujarat, India Atmiya University, Yogidham Gurukul, Kalavad Road, Rajkot, Gujarat 360005, India Lat 22.281673° 18/04/24 10:14 AM GMT +05:30
Main Building, B Wing, 2nd Floor	248	ICT enabled Classroom	Rajkot, Gujarat, India Atmiya University, Yogidham Gurukul, Kalavad Road, Rajkot, Gujarat 380005, India Lat 22,261673* Lat 22,261673* 18/04/24 10:16 AM GMT +05:30	Rajkot, Gujarat, India Atmiya University, Yogidham Gurukul, Kalavad Road, Rajkot, Gujarat 360005, India Lat 22,281673* Lat 22,281673* 18/04/24 10:16 AM GNT +05:30

Registrar





NAAC – Cycle – 1			
AISHE: U-0967			
Criterion 4 I & LR			
KI 4.1	M 4.1.1		

Main Building, B Wing, 2nd Floor	249	ICT enabled Classroom	Rajkot, Gujarat, India Almiya Uhiversity, Yogidham Gurukul, Kalavad Road, Rajkot, Gujarat 360005, India Lat 22.281673* Long 70.783176* 18/04/24 10:17 AM GMT +05:30	Rajkot, Gujarat, India Atmiya University, Yogidham Gurukul, Kalavad Road, Rajkot, Gujarat 360005, India Lat 22.281673° Long 70.768178° 18/04/24 10:18 AM GMT +05:30
Main Building, B Wing, 2nd Floor	250	ICT enabled Classroom	Rajkot, Gujarat, India Atmiya University, Yogidham Gurukul, Kalavad Road, Rajkot, Gujarat 360005, India Lat 22,2818/3* Lat 28,788/18/18/18/18/18/18/18/18/18/18/18/18/1	Rajkot, Gujarat, India Atmiya University, Yogidham Gurukul, Kalavad Road, Rajkot, Gujarat 360005, India Lat 22,251673* Long 70/583178* 18/04/24 10:19 AM GMT +05:30

Registrar





NAAC – Cycle – 1		
AISHE: U-0967		
Criterion 4	I & LR	
KI 4.1	M 4.1.1	

Main Building, B Wing, 2nd Floor	251	ICT enabled Classroom	Rajkot, Gujarat, India Atmiya University, Yogidham Gurukul, Kalavad Road, Rajkot, Gujarat 380005, India Lat 22_281673* Long 70/58478* 18/04/24 10:20 AM GMT +05:30	Rajkot, Gujarat, India Atmiya University, Yogidham Gurukul, Kalavad Road, Rajkot, Gujarat 360005, India Lat 22,281673* 18/04/24 10:20 AM GMT +05:30
Main Building, B Wing, 2nd Floor	252	ICT enabled Classroom	Rajkot, Quiarat, India Atmiya University, Yogidham Gurukul, Kalavad Road, Rajkot, Gujarat 380005, India Lat 22,251673* 18/04/24 10:21 AM GMT +05:30	Rajkot, Gujarat, India Atmiya University, Yogidham Gurukul, Kalavad Road, Rajkot, Gujarat 360005, India Lat 22,281673* 18/04/24 10:21 AM GMT +05:30





NAAC – Cycle – 1			
AISHE: U-0967			
Criterion 4 I & LR			
KI 4.1	M 4.1.1		

Main Building, B Wing, 2nd Floor	253	ICT enabled Classroom	Rajkot, Gujarat, India Atmiya University, Yogidham Gurukul, Kalavad Road, Rajkot, Gujarat 380005, India Lat 22.281673* Lang 20.785178* 18/04/24 10:22 AM GMT +05:30	Rajkot, Gujarat, India Atmiya University, Yogidham Gurukul, Kalavad Road, Rajkot, Gujarat 360005, India Lat 22.281673* Long 70.768178* 18/04/24 10:23 AM GMT +05:30
Main Building, B Wing, 2nd Floor	254	ICT enabled AV Step Room	Rajkot, Gujarat, India Atmiya University, Yogidham Gurukul, Kalavad Road, Rajkot, Gujarat 380005, India Lat 22.281673* Long 70.768178* 18/04/24 10:23 AM GMT +05:30	Rajkot, Gujarat, India Atmiya University, Yogidham Gurukul, Kalavad Road, Rajkot, Gujarat 360005, India Lat 22.281673° Long 70.788178° 18/04/24 10:24 AM GMT +05:30







NAAC – (AISHE:	•
Criterion 4	I & I D

Criterion 4 I & LR

KI 4.1 M 4.1.1

Main Building, B Wing, 2nd Floor	255	ICT enabled AV Step Room	Rajkot, Gujarat, India Atmiya University, Yogidham Gunukul, Kalavad Read, Rajkot, Gujarat 380005, India Lat 22.281673* Long 70.788178* 18/04/24 10:25 AM GMT +05:30	Rajkot, Gujarat, India Atmiya University, Yogidham Gurukul, Kalavad Road, Rajkot, Gujarat 360005, India Lat 22.281673* Long 70/58178* 18/04/24 10:25 AM GMT +05:30
Main Building, A Wing, 3rd Floor	301	ICT enabled Classroom	Rajkot, Gujarat, India 70,19-May, Maruti Nagar, Nana Mava, Rajkot, Gujarat 360005, India Lat 22,281467* Long 70,76832* 24/05/24 02:40 PM GMT +05:30	Rajkot, Gujarat, India 3-66, Satya Sai Hospital Rd, Maruti Nagar, Nana Maya, Rajkot, Gujarat 380005, India Lat 22.281538* Long 70.768377* 24/05/24 02:40 PM GMT +05:30







NAAC – Cycle – 1			
AISHE: U-0967			
Criterion 4 I & LR			
KI 4.1	M 4.1.1		

Main Building, A Wing, 3rd Floor	302	ICT enabled AV Step Room	Rajkot, Gujarat, India 3-86, Satya Sai Hospital Rd, Maruti Nagar, Nana Mava, Rajkot, Gujarat 380005, India Lat 22.281783* Long 70.768482* 24/05/24 02:41 PM GMT +05:30	Rajkot, Gujarat, India 3-68, Satya Sai Hospital Rd, Maruti Nagar, Nana Mava, Rajkot, Gujarat 360005, India Lat 22.281834* Long 70.78843* 24/05/24 02:41 PM GMT +05:30
Main Building, A Wing, 3rd Floor	303	ICT enabled Classroom	Rejkot, Gujarat, India 70,19+M6X, Maruti Nagar, Nana Mava, Rajkot, Gujarat 360005, India Lat 22,28155° Long 70,768267° 24/05/24 02:42 PM GMT +05:30	Rajkot, Gujarat, India 3-66, Setya Sai Hospital Rd, Maruti Nagar, Nana Mava, Rajkot, Gujarat 360005, India Lat 22.281768* Long 70.788478* 24/05/24 02:42 PM GMT +05:30





NAAC – Cycle – 1		
AISHE: U-0967		
Criterion 4	I & LR	
KI 4.1	M 4.1.1	

Main Building, A Wing, 3rd Floor	304	ICT enabled Classroom	Rajkot, Gujarat, India 3-66, Satya Sai Hospital Rd, Maruti Nagar, Nana Mava, Rajkot, Gujarat 360005, India Lat 22.281768* Long 70.788478* 24/05/24 02:43 PM GMT +05:30	Rajkot, Gujarat, India 70,J9+M6X, Maruti Nagar, Nana Mava, Rajkot, Gujarat 360005, India Lat 22.281742* Long 70.768288* 24/05/24 02:43 PM GMT +05:30
Main Building, A Wing, 3rd Floor	305	ICT enabled Classroom	Rajkot, Gujarat, India 70.19+M6X, Maruti Nagar, Nana Mava, Rajkot, Gujarat 360005, India Lat 22.251848* Long 70.76835* 24/105/24 02:45 PM GMT +05:30	Rajkot, Gujarat, India 70,19+M6X, Maruti Nagar, Nana Mava, Rajkot, Gujarat 360005, India Lat 22.281938* Long 70.768305* 24/05/24 02:45 PM GMT +05:30

1.







NAAC – Cycle – 1				
AISHE: U-0967				
Criterion 4 I & LR				
KI 4.1	M 4.1.1			

Main Building, A Wing, 3rd Floor	306	ICT enabled Classroom	Rajkot, Gujarat, India 3-68, Satya Sai Hospital Rd, Maruti Nagar, Nana Mava, Rajkot, Gujarat 380005, India Lat 22:282095* Long 70.768358* 24(05/24 02:46 PM GMT +05:30	Rajkot, Gujarat, India 70.19+Mex, Maruti Nagar, Nana Mava, Rajkot, Gujarat 380005, India Lat 22.28218* Long 70.768102* 24/05/24 02:47 PM GMT +05:30
Main Building, A Wing, 3rd Floor	307	ICT enabled Classroom	Rajkot, Gujarat, India 3-65, Satya Sai Hospital Rd, Maruti Nagar, Nana Mava, Rajkot, Gujarat 380005, India Lat 22.282003* Long 70.768381* 24/05/24 02-47 PM GMT +05:30	Rajkot, Gujarat, India 70.J9+M6X, Maruti Nagar, Nana Mava, Rajkot, Gujarat 360005, India Lat 22.28218* Long 70.788102* 24/05/24 02:47 PM GMT +05:30

Registrar





NAAC – Cycle – 1			
AISHE: U-0967			
Criterion 4 I & LR			
KI 4.1	M 4.1.1		

Main Building, A Wing, 3rd Floor	308	ICT enabled Classroom	Rajkot, Gujarat, India 70,19+M6X, Maruti Nagar, Nana Mava, Rajkot, Gujarat 360005, India Lat 22,282168* Long 70,788132* 24/05/24 02:48 PM GMT +05:30	Rajkot, Gujarat, India 70.19+MSX, Maruti Nagar, Nana Mava, Rajkot, Gujarat 360005, India Lat 22.281938* Long 70.788305* 24/05/24 02:45 PM GMT +05:30
Main Building, A Wing, 3rd Floor	311	ICT enabled Classroom	Rajkot, Gujarat, India 70,U9+M6X, Maruti Nagar, Nana Mava, Rajkot, Gujarat 360005, India Lat 22.28221* Long 70,768135* 24/05/24 02:49 PM GMT +05:30	Rajkot, Gujarat, India 3-88, Satya Sai Hospital Rd, Maruti Nagar, Nana Mava, Rajkot, Gujarat 360005, India Lat 22.282263* Long 70.788212* 24/05/24 02:49 PM GMT +05:30





NAAC – Cycle – 1				
AISHE: U-0967				
Criterion 4 I & LR				
KI 4.1 M 4.1.1				

Main Building, A Wing, 3rd Floor	312	ICT enabled Classroom	Rajkot, GJ, India Sriyasa Heopila Poot, Ram Dharry Rajkot, S60095, GJ: 105, Long 70, 706634 Qui 22, 2025, 105, Long 70, 706634 Qui 22, 2025, 205, Long AM CAM-03, 30 Stoto - Captared by GPS Map Camera	Rajkot, GJ, India Ram Dhum, Rajkot, 360005, GJ, India Lata 22,281821, Long 70,769602 S57247024, 1205 PM, GMT-105-30 Note: Captured by GFS Map Camera
Main Building, A Wing, 3rd Floor	314	ICT enabled Classroom	Rajkot, GJ India Maria Manux, Rajot, 3500%, GJ, India str. 22. 282288, Long 70 768089 state 2. Capitured by CFS Majo Camera	Rajkot, G.J.India Ram Dham, Rajkot, 360005, G.J. India Lat 22.281821, Long 70:765902 05/24/2024 17.59 FM GMT-0530 Note: - Captured by GPS Map Camera





NAAC – Cycle – 1			
AISHE: U-0967			
Criterion 4 I & LR			
KI 4.1	M 4.1.1		

Main Building, A Wing, 3rd Floor	315	ICT enabled Classroom	Rajkot, G. J. India Sirlyssi Hospital Road, Nara Marva, Rajkot, 360005, G. Judia La 22 287584, Long 70 768472 05/24/2024 72 08 PM GMT-105 30 Note: Clarulated by GPS Map Camera	Rajkot, GJ, India Satyasai Hospital Road, Nana Meuva, Rajkot, 36000s, GJ, Janier Lett 22 283584 (2007 70 768473 9572872024 12 08 PM GMT-05 30 Note: Captured by GPS Map Camero
Main Building, A Wing, 3rd Floor	316	ICT enabled Classroom	Rajkot, Gujarat, India 70,99+Mex, Maruti Nagar, Nana Mava, Rajkot, Gujarat 360005, India Lat 22,282168* Long 70,788132* 24/05/24 02:48 PM GMT +05:30	Atmiya University, Yogidham Gurukul Campus, Kalavad Road, Rajkot - 360005, Gujarat, INDIA Lat 22.281572* Long 70.766889* 18/04/24 03:03 PM







NAAC – Cycle – 1				
AISHE: U-0967				
Criterion 4 I & LR				
KI 4.1	M 4.1.1			

Main Building, B Wing, 3rd Floor	328	ICT enabled Classroom	Rejlich, Goljard, India Armiya College, 70,18+WV/3, Kalaved Rd, Nandanavan Society, Maruti Nagar, Ram Park, Rajlich, Gujard 360005, India Lar 22, 281852 Long 70,767306* 18/04/24 11:58 AM GMT +05:30	Rajkot, Gujarat, India 70.99-M6X, Maruti Nagar, Nana Mava, Rajkot, Gujarat 360005, India Lat 22.281314° Long 70.767653° 15/04/24 04:49 PM GMT +05:30
Main Building, B Wing, 3rd Floor	329	ICT enabled Classroom	Rajkot, Gujarat, India 70J9+M6X, Maruti Nagar, Nana Mava, Rajkot, Gujarat 360005, India Lat 22.281449° Long 70.767545° 15/04/24 04:50 PM GMT +05:30	Rajkot, Gujarat, India Yogidham Gurukul, Maruti Nagar, Nana Mava, Rajkot, Gujarat 360005, India Lat 22.281465° Long 70.767533° 15/04/24 04:50 PM GMT +05:30







NAAC – Cycle – 1				
AISHE: U-0967				
Criterion 4 I & LR				
KI 4.1 M 4.1.1				

Main Building, B Wing, 3rd Floor	332	ICT enabled Classroom	CLASS ROOM	Atmiya University, Yogidham Gurukul Campus, Kalavad Road, Rajkot - 360005, Gujarat, INDIA Lat 22.281572° Long 70.766889° 18/04/24 02:36 PM
Main Building, B Wing, 3rd Floor	333	ICT enabled Classroom	CASS ROOM	Atmiya University, Yogidham Gurukul Campus, Kalavad Road, Rajkot - 360005, Gujarat, INDIA Lat 22.281572* Long 70.766889* 18/04/24 02:58 PM





NAAC – Cycle – 1
AISHE: U-0967

Criterion 4 I & LR

KI 4.1 M 4.1.1

Main Building, B Wing, 3rd Floor	334	ICT enabled Classroom	Rajkot, Gujarat, India Yogidham Gurukui, Marutil Nagar, Nana Mava, Rajkot, Gujarat 360005, India Lat 22.281786* Long 70.797508* 28/06/24 92/34 PM GMT + 05/30	Rajkot, Gujarat, India Yogidham Gurukul, Maruti Nagar, Nana Mava, Rajkot, Gujarat 360005, India Lat 22.281785* Long 70.767508* 25/05/24 02:55 PM GMT +05:30
Main Building, B Wing, 3rd Floor	335	ICT enabled Classroom	Rajkot, Gujarat, India Vogidham Gurukul, Maruti Rager, Nana Meva, Rajkot, Gujarat 360005, India Lat 22.281786* Long 70.767508* 20/06/24 02:56 PM GMT + 05:30	Rajkot, Gujarat, India Armiya College, Kalavat Road, Nandanavan Society, Ram Park, Rajkot, Gujarat 360005, India Lat 22.280868* Long 70.787715* 25/08/24 02:57 PM GMT +05:30





NAAC – Cycle – 1		
AISHE: U-0967		
Criterion 4	I & LR	

Criterion 4	1 & LR
KI 4.1	M 4.1.1

Main Building, B Wing, 3rd Floor	336	ICT enabled Classroom	Rajkot, Gujarat, India Antino Cellejes, Kalavati Bioat, Haridanavan Society, Ram Park, Rajkut, Gujarat 360008, Lat 22 28 2680° Long 20 20 75 10 M GMT + 06:30



Main
Building,
B Wing,
3rd Floor

ICT enabled
Classroom









NAAC – Cycle – 1		
AISHE: U-0967		
Criterion 4	I & LR	
KI 4.1	M 4.1.1	

Main Building, B Wing, 3rd Floor	341	ICT enabled Class Room/ PG Seminar room	241 PC. SEMINAR ROOM.	Atmiya University, Yogidham Gurukul Campus, Kalavad Road, Rajkot - 360005, Gujarat, INDIA Lat 22.281572° Long 70.768889° 18/04/24 02:41 PM
Main Building, B Wing, 3rd Floor	342	ICT enabled Classroom	CLASS ROOM	GPS Map Camera Atmiya University, Yogidham Gurukul Campus, Kalavad Road, Rajkot - 360005, Gujarat, INDIA Lat 22.291572* Long 70.766889* 18/04/24 02:42 PM

Page **62** of **98**



NAAC – Cycle – 1			
AISHE: U-0967			
Criterion 4 I & LR			
KI 4.1	M 4.1.1		

Main Building, B Wing, 3rd Floor	343	ICT enabled Class Room/ PG Seminar room	SED PE SEMINAT ROOM	Atmiya University, Yogidham Gurukul Campus, Kalavad Road, Rajkot - 360005, Gujarat, INDIA Lat 22.281572° Long 70.768889° 18/04/24 02:45 PM
Main Building, B Wing, 3rd Floor	344	ICT enabled Classroom	THE PLANS ROOM	Atmiya University, Yogidham Gurukul Campus, Kalavad Road, Rajkot - 360005, Gujarat, INDIA Lat 22.281572° Long 70.766888° 18/04/24 02:46 PM







NAAC – Cycle – 1		
AISHE: U-0967 Criterion 4 I & LR		
KI 4.1	M 4.1.1	

Main Building, B Wing, 3rd Floor	345	ICT enabled Classroom	ZAS CLASS ROOM	Atmiya University, Yogidham Gurukul Campus, Kalavad Road, Rajkot - 360005, Gujarat, INDIA Lat 22.281572° Long 70.766889° 18/04/24 02:49 PM
Main Building, B Wing, 3rd Floor	346	ICT enabled Classroom	342 CLASS ROOM	Atmiya University, Yogidham Gurukul Campus, Kalavad Road, Rajkot - 360005, Gujarat, INDIA Lat 22.281572* Long 70.766889* 18/04/24 02:43 PM

Registrar
Atmiya University
Rajkot
Atmiya University, Rajkot-Gujarat-India





NAAC – Cycle – 1
AISHE: U-0967

Criterion 4 I & LR

KI 4.1 M 4.1.1

Main Building, B Wing, 3rd Floor	347	ICT enabled AV Step Room	Rajkot, Gujarat, India 70/9-MeX, Maruti Nagar, Nana Mava, Rajkot, Gujarat 360006, India Lat 22.281562* Long 70.767615* 25/05/24 03:27 PM GMT +05:30	Rajkot, Gujarat, India 70J9+M6X, Maruti Nagar, Nana Mava, Rajkot, Gujarat 380005, India Lat 22.281552° Long 70.767615° 25/05/24 03:27 PM GMT+05:30
Main Building, B Wing, 3rd Floor	348	ICT enabled AV Step Room	Rajkot, Gujarat, India 7-U9+M6X, Maruti Nagar, Nana Mava, Rajkot, Gujarat 360005, India Lat 22.281449° Long 70.767886° 25/05/24 03:29 PM GMT +05:30	Rajkot, Gujarat, India 7Q.19+M6Y, Maruti Nagar, Nana Mava, Rajkot, Gujarat 360005, India Lat 22.281621² Long 70.768054° 23)05/24 09:08 AM GMT +05:30







NAAC – Cycle – 1 AISHE: U-0967		
Criterion 4	I & LR	
KI 4.1	M 4.1.1	

Main Building, A Wing, 4th Floor	401	ICT enabled AV Step Room	Rajkot, Gujarat, India 70,19-M6X, Manuti Nagar, Nana Mava, Rajkot, Gujarat 360005, India Lat 22,281548° Long 70,7683011 15/04/24 03:55 PM GMT +05:30	Rajkot, Gujarat, India 70,19+M6X, Maruti Nagar, Nana Mava, Rajkot, Gujarat 360005, India Lat 22.281579° Long 70.768141° 15/04/24 03:54 PM GMT+05:30
Main Building, A Wing, 4th Floor	402	ICT enabled AV Step Room	Rajkot, Gujarat, India 70,99-Map, Kanuti Nagar, Nana Mava, Rajkot, Gujarat 360005, India Lat 22.281566* Long 70.768174* 15/04/24 03:56 PM GMT +05:30	Rajkot, Gujarat, India 70,19-M6X, Maruti Nagar, Nana Mava, Rajkot, Gujarat 360005, India Lat 22.281591° Long 70.768148° 15/04/24 03:56 PM GMT +05:30





NAAC – Cycle – 1	
AISHE: U-0967	
Criterion 4	I & LR

M 4.1.1

KI 4.1

Main Building, A Wing, 4th Floor	403	ICT enabled Classroom	Rajkot, Gujarat, India 3-88, Sayy Sa Hospital Rd, Maruli Nagar, Nana Mava, Rajkot, Gujarat 360005, India 1a 22 221637* Long 70:788427* 18/12/23 01:18 PM GMT +05:30	Rajkot, Gujarat, India 3-66, Satya Sai Hospital Rd, Maruti Nagar, Nana Mava, Rajkot, Gujarat 360005, India Lat 22 228725° Long 70.768338° 18/12/23 01:18 PM GMT +05:30
Main Building, A Wing, 4th Floor	404	ICT enabled Classroom	Rajkot, Gujarat, India 3-86, Satya Sai Hospital Rd, Maruti Nagar, Nana Mave, Rajkot, Gujarat 360005, India Lat 22,273 01:18 PM GNT +05:30	Rajkot, Gujarat, India 3-86, Satya Sal Hospital Rd, Manuti Nagar, Nana Mava, Rajkot, Gujarat 360005, India Lat 22,281744* Lat





NAAC – Cycle – 1 AISHE: U-0967				
Criterion 4 I & LR				
KI 4.1	M 4.1.1			

Main Building, A Wing, 4th Floor	405	ICT enabled Classroom	Rajkot, Gujarat, India 70,19+858, Maruti Nagar, Nana Mava, Rajkot, Gujarat 360005, India Lat 22.281912* Long 70.788278* 18/12/23 01:20 PM GMT +05:30	Rajkot, Gujarat, India 8-68, Satya Sai Hospital Rd, Maruti Nagar, Nana Mava, Rajkot, Gujarat 360005, India Lat 22.28194* Long 70.788312* 18/12/23 01:20 PM GMT +05:30
Main Building, A Wing, 4th Floor	406	ICT enabled Classroom	Rajkot, Gujarat, India 3-68, Saya Sai Hespital Idi, Maruti Nagar, Nana Mava, Rajkot, Gujarat 360005, India Lat 22.22f92t* Long 70.788311* 18/12/23.01:21 PM GMT +05:30	Rajkot, Gujarat, India 70,19+R58, Maruti Nagar, Nana Mava, Rajkot, Gujarat 360005, India Lat 22.282061* Long 70.768215* 18/12/23 01:21 PM GMT +05:30





	NAAC -	Cycle – 1	
	AISHE:	U-0967	
~	_		

Criterion 4 I & LR

KI 4.1 M 4.1.1

Main Building, A Wing, 4th Floor	407	ICT enabled Classroom	Rajkot, Gujarat, India 70,J9+R58, Maruti Nagar, Nana Mava, Rajkot, Gujarat 360005, India Lat 22.282056* Long 70.768215* 18/12/23 01:21 P.M. GMT +05:30



Main ICT enabled Building, Classroom 408 A Wing, /Boys common 4th Floor room





Registrar





NAAC – Cycle – 1		
AISHE: U-0967		
Criterion 4	I & LR	

M 4.1.1

KI 4.1

Main Building, A Wing, 4th Floor	410	ICT enabled Classroom	Rajkot, Gujarat, India 70M9-37V. Sayasai Hosiridi Id., Maruri Nagar, Nana Mava, Rajkot, Gujarat 30000s, India Lul 22.24322881 Lul 22.24322881 17/03/24 03:08 PM GMT +08:30	Rajkot, Gujarat, India 70M9+37V, Satyasal Hospital Rd, Maruti Nagar, Nans Mava, Rajkot, Gujarat 360005, India Lat 22.22288* Long 70.768205* 17/05/24 03:09 PM GMT +05:30
Main Building, A Wing, 4th Floor	411	ICT enabled Classroom	Rajkot, Gujarat, India 3-88, Satya Sal Hespital Rd, Maruti Nagar, Nana Mava, Rajkot, Gujarat Ling 20-205831 17/09/24 03108 PM GMT + 08130	Rajkot, Gujarat, India 3-68, Satys Sai Huspital Rd, Maruti Nagar, Nana Mevz, Rajkot, Gujarat 360006, India Lat 22 282269* Long 70/368404* 17/05/24 03:09 PM GMT +05:30







NAAC – Cycle – 1		
AISHE: U-0967		
Criterion 4	I & LR	

M 4.1.1

KI 4.1

Main Building, A Wing, 4th Floor	413	ICT enabled Classroom	Rajkot, Gujarat, India 70M0+37V, Savyasi Hospital Rd, Marufi Nagar, Nana Mava, Rajkot, Olgana 360300, ordia Olgana 360300, ordia Leng 207-68504* 17/709/24 03/10 PM OMT +05/30	Rajkot, Gujarat, India 3-68, Satya Sai Hospital Rd, Manuli Nagar, Nana Mava, Rajkot, Gujarat 380005, India Lat 22-282284* Long 70/38394* 17/05/24 0310 PM GMT +05:30
Main Building, A Wing, 4th Floor	414	ICT enabled Classroom	Rajkot, Gujarat, India Rajkot, Gujarat, India Rajkot, Gujarat, India Rajkot, Gujarat, India Rajkot, Gujarat Ra	Rajkot, Gujarat, India 70M9+37V, Satyasai Hospital Rd, Maruti Nagar, Nana Mava, Rajkot, Gujarat 880005, India Lat 22.282377* Long 70.788128* 18/12/23 01:24 PM GMT +05:30

Registrar





NAAC – Cycle – 1 AISHE: U-0967		
Criterion 4	I & LR	
KI 4.1	M 4.1.1	

Main Building, B Wing, 4th Floor	427	ICT enabled Classroom	Rajkot, Gujarat, India 70,18+90W, Maruti Nagar, Nana Mava, Rajkot, Gujarat 360005, India Lat 22.281261° Long 70.767575° 15/04/24 04:29 PM GMT +05:30	Rajkot, Gujarat, India 70,18+90W, Maruti Nagar, Nana Mava, Rajkot, Gujarat 360005, India Lat 22.28128° Long 70.767556° 15/04/24 04:28 PM GMT+05:30
Main Building, B Wing, 4th Floor	428	ICT enabled Classroom	Rajkot, Gujarat, India 70,19+M8X, Maruti Nagar, Nana Mava, Rajkot, Gujarat 360005, India Lat 22.281369° Long 70.76754° 15/04/24 04:30 PM GWT +05:30	Rajkot, Gujarat, India Yogidham Gurukul, Maruti Nagar, Nana Mava, Rajkot, Gujarat 360005, India Lat 22.281381* Long 70.767522* 15/04/24 04:29 PM GMT +05:30





NAAC – Cycle – 1 AISHE: U-0967		
Criterion 4	I & LR	
KI 4.1	M 4.1.1	

Main Building, B Wing, 4th Floor	430	ICT enabled Classroom	Rajkot, Gujarat, India Yogidham Gurukul, Maruti Nagar, Nana Mava, Rajkot, Gujarat 360005, India Lat 22.281548° Long 70.767496° 15/04/24 04:31 PM GMT +05:30	Rajkot, Gujarat, India Yogidham Gurukul, Maruti Nagar, Nana Mava, Rajkot, Gujarat 360005, India Lat 22.281578* Long 70.76743* 15/04/24 04:31 PM GMT +05:30
Main Building, B Wing, 4th Floor	431	ICT enabled Classroom	Rajkot, Gujarat, India Yogidham Gurukul, Maruti Nagar, Nana Mava, Rajkot, Gujarat 360005, India Lat 22.281616* Long 70.767338* 15/04/24 04:32 PM GMT +05:30	Rajkot, Gujarat, India Yogidham Gurukul, Maruti Nagar, Nana Mava, Rajkot, Gujarat 360005, India Lat 22.281632* Long 70.767336* 15/04/24 04:32 PM GMT +05:30







NAAC – Cycle – 1				
AISHE: U-0967				
Criterion 4	I & LR			
KI 4.1	M 4.1.1			

Main Building, B Wing, 4th Floor	432	ICT enabled Classroom	Rajkot, Gujarat, India Yogidham Gurukul, Maruti Nagar, Nana Mava, Rajkot, Gujarat 360005, India Lat 22.28156* Long 70.79737* 15/04/24 04:32 PM GMT +05:30	Rajkot, Gujarat, India Yogidham Gurukul, Maruti Nagar, Nana Mava, Rajkot, Gujarat 360005, India Lat 22.281746* Long 70.767419* 15/04/24 04:33 PM GMT +05:30
Main Building, B Wing, 4th Floor	433	ICT enabled Classroom	Rajkot, Gujarat, India Yogiaham Gurukul, Maruti Nagar, Nana Mava, Rajkot, Gujarat 360005, India Lat 22, 221739 Long 70.767354° 15/04/24 04:33 PM GMT +05:30	Rajkot, Gujarat, India Yogidham Gurukul, Maruti Nagar, Nana Mava, Rajkot, Gujarat 360005, India Lat 22.281746* Long 70.76741* 15/04/24 04:33 PM GMT +05:30





NAAC – Cycle – 1				
AISHE: U-0967				
Criterion 4	I & LR			

KI 4.1

Main Building, B Wing, 4th Floor	434	ICT enabled Classroom	Rajkot, Gujarat, India Armiya College, 70,18+W73, Kalawad Rd, Nandanavan Society, Maruti Nagar, Ram Park, Rajkot, Gujarat 300005, India Lat 22.2818522 Long 70.787308* 16/04/24 11:56 AM GMT +05:30	Rajkot, Gujarat, India Yogidham Gurukul, Maruti Nagar, Nana Mava, Rajkot, Gujarat 360005, India Lat 22.281465* Long 70.767533° 15/04/24 04:50 PM GMT +05:30
Main Building, B Wing, 4th Floor	435	ICT enabled Classroom	Rajkot, Gujarat, India Almiya College, 70.18+WV3, Kalevad Rd, Nandanevan Society, Maruti Nagar, Ram Park, Rajkot, Gujarat 380005, India Lat 22.2818981 Long 70.787275° 15/04/24 04:35 PM GMT +05:30	Rajkot, Gujarat, India Armiya College, 7cJ8+WV3, Kalavad Rd, Nandanavan Society, Maruti Nagar, Ram Park, Rajkot, Gujarat 360005, India Latt 22.28194 Long 70.767238* 15/04/24 04:34 FM GMT +05:30

Registrar

Atmiya University

Atmiya University, Rajkot-Gujarat-India

Rajkot





NAAC – Cycle – 1				
AISHE: U-0967				
Criterion 4 I & LR				

KI 4.1

Main Building, B Wing, 4th Floor	437	ICT enabled Classroom	Rajkot, Gujarat, India 5, Nandanavan Society, Ram Park, Rajkot, Gujarat 360005, India Lat 22.283111° Long 70.767085° 15/04/24 04:41 PM GMT +05:30	Rajkot, Gujarat, India 70M8+8WM, Kalavad Rd, opp. Atmiya Collage, Nandanavan Society, Ram Park, Rajkot, Gujarat 36000S, India Lat 22.28372* Long 70.767272* 15/04/24 04:41 PM GMT +05:30
Main Building, B Wing, 4th Floor	438	ICT enabled Classroom	Rajkot, Gujarat, India Armiya Colege, 70,38+W/3, Kalavad Rd, Nandanavan Society, Maruti Nagar, Ram Park, Rajkot, Gujarat 360005, India Lat 22,281975* Lat 22,281975* 15/04/24 04:42 PM GMT +05:30	Rajkot, Gujarat, India Armiya College, 70,19+WV3, Kalavad Rd, Nandanavan Society, Maruti Nagar, Ram Park, Rajkot, Gujarat, 380005, India Lat 22,2820372 Long 70,787452* 15/04/24 04:42 PM CMT +05:30

Registrar





		NAAC –	Cycle – 1		
		AISHE:	U-0967		
~	• .	 -		- A	

Criterion 4 I & LR

KI 4.1 M 4.1.1

Main Building, B Wing, 4th Floor	440	ICT enabled Classroom	Rajkot, Gujarat, India Armiya Collego, 70.18-WV3, Kalavad Rd, Nandanavan Society, Maruti Nagar, Ram Park, Rajkot, Gujarat 300005, India Lat 22.28201 Long 70.7675691 15/04/24 04:43 PM GMT +05:30	Rajkot, Gujarat, India Armiya College, 70,18+W/3, Kalavad Rd, Nandanavan Society, Maruti Nagar, Ram Park, Rajkot, Gujarat 360006, India Lat 22.280°1 Long 70.767569° 15/04/24 04:43 PM GMT +05:30
Main Building, B Wing, 4th Floor	441	ICT enabled Classroom	Rajkot, Gujarat, India 70,19+MSX, Maruti Nagar, Nana Mava, Rajkot, Gujarat 360005, India Lat 22.281874° Long 70.767707* 15/04/24 04:44 PM GMT+05:30	Rajkot, Gujarat, India 70,19-M6X, Maruti Nagar, Nana Mava, Rajkot, Gujarat 360005, India Lat 22.281919* Long 70.767744* 15/04/24 04:43 PM GMT +05:30





NAAC – Cycle – 1				
AISHE: U-0967				
Criterion 4	I & LR			

KI 4.1

Main Building, B Wing, 4th Floor	442	ICT enabled Classroom	Rajkot, Gujarat, India 70,19+MSX, Maruti Nagar, Nana Mava, Rajkot, Gujarat 360005, India Lat 22.281807° Long 70.767676° 15/04/24 04:44 PM GMT +05:30	Rajkot, Gujarat, India 70,19-M6X, Maruti Nagar, Nana Mava, Rajkot, Gujarat 360005, India Lat 22.281799° Long 70.7677° 15/04/24 04:44 PM GMT +05:30
Main Building, B Wing, 4th Floor	443	ICT enabled Classroom	Rajkot, Gujarat, India 70,19+M6X, Maruti Nagar, Nana Mava, Rajkot, Gujarat 360005, India Lat 22.281726° Long 70.767574° 16/04/24 11:55 AM GMT +05:30	Rajkot, Gujarat, India 7Q.19+M6X, Maruti Nagar, Nana Mava, Rajkot, Gujarat 360005, India Lat 22.281628* Long 70.767956* 15/04/24 04:46 PM GMT +05:30





NAAC – Cycle – 1 AISHE: U-0967					
Criterion 4 I & LR					
KI 4.1 M 4.1.1					

Main Building, B Wing, 4th Floor	444	ICT enabled Classroom	Rajkot, Gujarat, India 70.J9+M6X, Maruti Nagar, Nana Mava, Rajkot, Gujarat 360005, India Lat 22.281556° Long 70.767949° 15/04/24 04:46 PM GMT +05:30	Rajkot, Gujarat, India 70.J9+M6X, Maruti Nagar, Nana Mava, Rajkot, Gujarat 360005, India Lat 22.281628* Long 70.767956* 15/04/24 04:46 PM GMT +05:30
Main Building, B Wing, 4th Floor	445	ICT enabled Classroom	Rajkot, Gujarat, India 70,J9+M6X, Maruti Nagar, Nana Mava, Rajkot, Gujarat 360005, India Lat 22.281564° Long 70.767954° 15/04/24 04:47 PM GMT +05:30	Rajkot, Gujarat, India 70J9+M6X, Maruti Nagar, Nana Mava, Rajkot, Gujarat 360005, India Lat 22.2815° Long 70.767988° 15/04/24 04:46 PM GMT +05:30





NAAC – Cycle – 1		
AISHE: U-0967		
Criterion 4	I & LR	

Criterion 4	I & LR
KI 4.1	M 4.1.1

Main Building, B Wing, 4th Floor	446	ICT enabled AV Step Room	Rajkot, Gujarat, India 70.19+M6X, Maruti Nagar, Nana Mava, Rajkot, Gujarat 360005, India Lat 22.281536* Long 70.767988* 15/04/24 04:47 PM GMT +05:30	Rajkot, Gujarat, India 7Q.19+M6X, Maruti Nagar, Nana Mava, Rajkot, Gujarat 360005, India Lat 22.281524° Long 70.767987° 15/04/24 04:47 PM GMT +05:30
Main Building, B Wing, 4th Floor	447	ICT enabled AV Step Room	Rajkot, Gujarat, India 7Q.19+M6X, Maruti Nagar, Nana Mava, Rajkot, Gujarat 360005, India Lat 22.28131* Long 70.767964* 15/04/24 04:48 PM GMT +05:30	Rajkot, Gujarat, India 70,19+M6X, Maruti Nagar, Nana Mava, Rajkot, Gujarat 360005, India Lat 22.281467* Long 70,768026* 15/04/24 04:48 PM GMT +05:30







NAAC – Cycle – 1					
AISHE: U-0967					
Criterion 4 I & LR					
KI 4.1 M 4.1.1					

Details of ICT enabled Classrooms, Smart Classroom and AV Step room - Haridarshanam Building

Location	Room No.	Resource Type	Outside view	Inside view
Haridarshanam Building, 2 nd Floor	207	ICT enabled Classroom	Rajkot, Gujarat, India 7qmg-spc2, Amin Marg, Gangdav Park, Gulab Vatika, Rajkot, Gujarat 360001, India Lat 22.2843° Long 70.776244° 08/11/24 10:17 AM GMT +05:30	Rajkot, Gujarat, India 4, Ito, Swati Society, Maruti Nagar, Nana Mava, Rajkot, Gujarat 360005, India Lat 22.279358* Long 70.768254* 06/11/24 10:18 AM GMT +05:30
Haridarshanam Building, 2 nd Floor	208	ICT enabled Classroom	Rajkot, Gujarat, India 7QJ8+5RQ, Atmiya Univ Rd, Marufi Nagar, Nana Mava, Rajkot, Gujarat 360005, India Lat 22.206689 Lat 22.7004/24 09:48 AM GMT +05:30	Rejiot, Gujarat, India Block No.18 A, Swati Society Mair Rose, Yalv ad Rd, Maruti Nagar, N. 1 M.J. R.R. lot, Gujarat se0005, india Lar 22.280238* Lar 22.280238* Ls/04/24 11:33 AM GMT +05:3(



NAAC – Cycle – 1 AISHE: U-0967				
Criterion 4 I & LR				
KI 4.1	M 4.1.1			

Haridarshanam Building, 2 nd Floor	209	ICT enabled Classroom	Rajkot, Gujarat, India 70,81-5RQ, Atmiya Univ Rd, Maruti Nagar, Nana Mava, Rajkot, Gujarat 360005, India Lat 22.280688* Long 70.767318* 27/04/24 09:48 AM GMT +05:30	Rajkot, Gujarat, India 70.J8+SRQ, Atmiya Univ Rd, Maruti Nagar, Nana Mava, Rajkot, Gujarat 360005, India Lat 22.280659* Long 70.767328* 15/04/24 11:30 AM GMT +05:30
Haridarshanam Building, 2 nd Floor	211	ICT enabled Classroom	Rajkot, Gujarat, India 26-b, 26-b, 26-b, 841 Society Rd, No 3, Nana Mava, Rajkot, Gujarat 380005, India Lat 22.280158* Long 70.767255* 06/11/24 10:22 AM GMT +05:30	Rajkot, Gujarat, India 4, 10, Swati Society, Maruti Nagar, Nana Mava, Rajkot, Gujarat a80005, India Let 22.27929' Long 70.768332' 06/11/24 10:23 AM GMT +05:30

Pajkol *



NAAC – Cycle – 1				
AISHE: U-0967				
Criterion 4 I & LR				
KI 4.1	M 4.1.1			

Haridarshanam Building, 2 nd Floor	212	ICT enabled Classroom	Rajkot, Gujarat, India 7qi8+v34, Ram Park, Rajkot, Gujarat 360005, India Lat 22.282128° Long 70.765208° 06/11/24 10:24 AM GMT +05:30	Rajkot, Gujarat, India 7qn9+w66, Swati Society, Maruti Nagar, Nana Mava, Rajkot, Gujarat 380005, India Lat 22.279697* Long 70.76783* 06/11/24 10:24 AM GMT +05:30
Haridarshanam Building, 2 nd Floor	213	ICT enabled Classroom	Rajkot, Gujarat, India Block No.16 A, Swati Society Main Road, Kalavad Rd, Maruti Nagar, Nana Mava, Rajkot, Gujarat 360005, India Lat 22.280343" Long 70.76744" 06/11/24 10:25 AM GMT +05:30	Rajkot, Gujarat, India Yogidham Gurukul Campus, Kalavad Rd, Nandanavan Society, Maruti Nagar, Nana Mava, Rajkot, Gujarat 360005, India Lat 22.281317* Long 70.766851* 06/11/24 10:25 AM GMT +05:30





NAAC – Cycle – 1 AISHE: U-0967					
Criterion 4 I & LR					
KI 4.1	M 4.1.1				

Haridarshanam Building, 2 nd Floor	214	ICT enabled Classroom	Rajkot, Gujarat, India 7qmg+pc2, Amin Marg, Gangdev Park, Gulab Vatika, Rajkot, Gujarat 360001, India Lat 22.284297* Long 70.776244* 06/11/24 10:27 AM GMT +05:30	Rajkot, Gujarat, India Yogidham Gurukul Campus, Kalavad Rd, Nandanavan Society, Maruti Nagar, Nana Maya, Rajkot, Gujarat 360005, India Lat 22.281317* Long 70.766851* 06/11/24 10:25 AM GMT +05:30
Haridarshanam Building, 2 nd Floor	216	ICT enabled Classroom	Rajkot, Gujarat, India 70;8+9qw, Maruti Nagar, Nana Mava, Rajkot, Gujarat 360005, India Lat 22.280738* Long 70.767058* 06/11/24 10:28 AM GMT +05:30	Rajkot, Gujarat, India 4, 10, Swati Society, Maruti Nagar, Nana Mava, Rajkot, Gujarat 360005, India Lat 22.279359* Long 70.768249* 06/11/24 10:30 AM GMT +05:30





NAAC – Cycle – 1						
AISHE: U-0967						
Criterion 4 I & LR						
KI 4.1 M 4.1.1						

Haridarshanam Building, 2 nd Floor	217	ICT enabled Classroom	CLASSROOM Rajkot, Gujarat, India 402, Nandanavan Society, Ram Park, Rajkot, Gujarat 360005, Incia Lat 22.28304* Long 70.766808* 06/11/24 10:30 AM OMT +05:30	Rajkot, Gujarat, India 7m8+4pp, Nandanavan Society, Ram Park, Rajkot, Gujarat 380005, India Lat 22.282821° Long 70.766829° 06/11/24 10:36 AM GMT +05:30
Haridarshanam Building, 2 nd Floor	218	ICT enabled Classroom	Rajkot, Gujarat, India 70,J8+5RQ, Atmiya Univ Rd, Maruti Nagar, Nana Mava, Rajkot, Gujarat 360005, India 22,280648* Long 70,767298* 02/05/24 09:00 AM GMT +05:30	Rajkot, Gujarat, India Block No.16 A, Swati Society Main Road, Kalavad Rd, Maruti Nagar, Nana Mava, Rajkot, Gujarat 380005, India La 22.280418 Long 70.767577* 15/04/24 11:35 AM GMT +05:30







NAAC – Cycle – 1 AISHE: U-0967					
Criterion 4 I & LR					
KI 4.1	M 4.1.1				

Haridarshanam Building, 3 rd Floor	307	ICT enabled Classroom	Rajkot, Gujarat, India 70,18+5RQ, Atmiya Univ Rd, Maruti Nagar, Nana Mava, Rajkot, Gujarat 360005, India Lat 22.280652* Long 70.767332* 19/04/24 09:17 AM GMT +05:30	Rajkot, Gujarat, India Block No.16 A, Swati Society Main Road, Kalavad Rd, Maruti Nagar, Nana Mava, Rajkot, Gujarat 360005, India La 22.280038* Long 70.7e7384* 15/04/24 111/8 AM GMT +05:30
Haridarshanam Building, 3 rd Floor	308	ICT enabled Classroom	Rajkot, Gujarat, India 70,18-5RQ, Atmiya Univ Rd, Maruti Nagar, Nana Mava, Rajkot, Gujarat 360005, India Lat 22.280652* Long 70.767332* 19/04/24 09:18 AM GMT +05:30	Rajkot, Gujarat, India Block No.16 A, Swati Society Main Rosd, Kalavad Rd, Maruti Nagar, Nans Mava, Rajkot, Gujarat 360005, India Lar 22. 280328* Long 70.767451* 15/04/24 11:47 AM GMT +05:30







NAAC – Cycle – 1 AISHE: U-0967						
Criterion 4 I & LR						
KI 4.1 M 4.1.1						

Haridarshanam Building, 3 rd Floor	309	ICT enabled Classroom	Rajkot, Gujarat, India 70,81-5RQ, Atmiya Univ Rd, Maruti Nagar, Nana Mava, Rajkot, Gujarat 360005, India Lat 22.280665° Long 70.767317° 27/04/24 09:47 AM GMT +05:30	Rajkot, Gujarat, India 3-25, Swati Society Rd No 2, Maruti Nagar, Nane Mava, Rajkot, Gujarat 360005, India Lat 22,280173* Long 70,767677* 15/04/24 11:44 AM GMT +05:30
Haridarshanam Building, 3 rd Floor	311	ICT enabled Classroom	Rajkot, Gujarat, India 7qi8-5rq, Atmiya Univ Rd, Maruti Nagar, Nana Mava, Rajkot, Gujarat 360005, India Lat 22.280695* Long 70.767293* 06/11/24 11:34 AM GMT +05:30	Rajkot, Gujarat, India 28, Swati Society Ra No 3, Maruti Nagar, Nana Mava, Rajkot, Qujarat 380005, India Lat 22.279947* Long 70.76749* 06/11/24 11:38 AM GMT +05:30







NAAC – Cycle – 1					
AISHE: U-0967					
Criterion 4 I & LR					
KI 4.1	M 4.1.1				

Haridarshanam Building, 3 rd Floor	312	ICT enabled Classroom	Rajkot, Gujarat, India 70,38+5RQ, Atmiya Univ Rd, Maruti Nagari, Nana Mava, Rajkot, Gujarat 360005, India Lat 22:2806555* Long 70.7678337* 19/04/24 09:22 AM GMT+05:30 Google	Rajkot, Gujarat, India 70,J8+5PH, Vrindavan Society, Nana Mava, Rajkot, Gujarat 360005, India Lat 22,28042° Long 70.766799° 15/04/24 11:43 AM GMT +05:30
Haridarshanam Building, 3 rd Floor	318	ICT enabled Seminar Hall	Rajkot, Gujarat, India 7QJB+SRQ, Atmiya Univ Rd, Maruti Nagar, Nana Mava, Rajkot, Gujarat 360005, India Lat 22.280652* Long 70.787326* 19/04/24 09:24 AM GMT +05:30 Google	Rajkot, Gujarat, India Block No.16 A, Swati Society Main Road, Kalavad Rd, Maruti Nagar, Nana Mava, Rajkot, Gujara 360005, India Lat 22.2804.21 Long 70.767577* 15/04/24 11:38 AM GMT +05:30







NAAC – Cycle – 1 AISHE: U-0967						
Criterion 4 I & LR						
KI 4.1 M 4.1.1						

Haridarshanam Building, 3 rd Floor	319	ICT enabled Seminar Hall	Rajkot, Gujarat, India 70,38+SRQ, Atmiya Univ Rd, Maruti Nagar, Nana Mava, Rajkot, Gujarat 360005, India Lat 22,28065° Long 70.767317° 27/04/24 09-46 AM GMT +05-30	Raikof, Gujarat, India Block No.18 A, Swati Society Main Road, Kalavad Rd, Maruti Nagar, Nana Mava, Rajkot, Gujarra \$80006, India Laz 2.280415° Long 70.767577° 15/04/24 11:38 AM GMT +05:30
Haridarshanam Building, 3 rd Floor	325	ICT enabled Classroom	Rajkot, Gujarat, India 7aj8+9qw, Maruti Nagar, Nana Mava, Rajkot, Gujarat 360005, India Lat 22.280761° Long 70.767308° 06/11/24 11:36 AM GMT +05:30	Rajkot, Gujarat, India Yogidham Guntukul Campus, Kalavad Rd, Nandanavan Society, Maruti Nagar, Nana Mava, Rajkot, Gujarat 360005, India Lat 22.281684° Long 70.766774° 08/11/24 11:33 AM GMT +05:30







NAAC – Cycle – 1 AISHE: U-0967				
Criterion 4	I & LR			
KI 4.1	M 4.1.1			

Haridarshanam Building, 3 rd Floor	327	ICT enabled Classroom	Rajkot, Gujarat, India 7QJ8+SRQ, Atmiya Univ Rd, Maruti Nagar, Nana Mava, Rajkot, Gujarat 380005, India Lat 22.280685° Long 70.767334° 19/04/24 09:15 AM GMT +05:30	Rajkot, Gujarat, India 6, Kalavad Rd, Nandanavan Society, Kalawad Rd, Nandanavan Society, Ram Park, Rajkot, Gujarat 360006, India Lat 22.825525 Long 70.756834* 15/04/24 11:45 AM GMT +05:30
Haridarshanam Building, 3 rd Floor	328	ICT enabled Classroom	Rajkot, Gujarat, India 70,04:6RQ, Atmiya Univ Rd, Maruti Nagar, Nana Mava, Rajkot, Gujarat 360005, India Lat 22.280655° Long 70,767334° 19/04/24 09:15 AM GMT +05:30	Rajkot, Gujarat, India Yogidham Gurukul, Maruti Nagar, Nana Mava, Rajkot, Gujarat 360005, India Lat 22.281622* Long 70.766801* 15/04/24 11:46 AM GMT +05:30







NAAC – Cycle – 1 AISHE: U-0967						
					Criterion 4 I & LR	
KI 4.1 M 4.1.1						

Haridarshanam Building, 3 rd Floor	329	ICT enabled Classroom	Rajkot, Gujarat, India 7QJ8+5RQ, Atmiya Univ Rd, Maruti Nagar, Nana Mava, Rajkot, Gujarat 360005, India Lat 22 280655° Long 70.767334* 19/04/24 09:15 AM GMT +05:30	Rajkot, Gujarat, India Block No.16 A, Swatt Society Main Road, Kalavad Rd, Maruti Nagar, Nana Mava, Rajkot, Gujarat 360005, India Lat 22.280033* Long 70.767.394* 15j04/24 11:49 AM GMT +05:30
---	-----	-----------------------------	---	--

T.



Page **91** of **98**



NAAC – Cycle – 1					
AISHE: U-0967					
Criterion 4 I & LR					
KI 4.1	M 4.1.1				

Details of ICT enabled Classrooms, Smart Classroom and AV Step room - Science Building

Location	Room No.	Resource Type	Outside view	Inside view
Science Building, 1st Floor	101	ICT enabled Classroom	Rajkot, Gujarat, India Popishan Gurkul, Maud Nagar, Nana Mara, Rajkot, Oujarat 300005, India Late 20, 20, 2007 Let 20, 200	Rajkot, Gujarat, India Yogidham Gurukul Campus, Kalawad Rd, Nandanavan Society, Marufi Nagar, Nana Mava, Rajkot, Gujarat 360005, India Lat 22.281645* Long 70.766733* 09/10/23 10:41 AM GMT +05:30
Science Building, 1st Floor	102	ICT enabled Classroom	Rajkot, Gujarat, India Pogotham Guriadi, Maruti Najar, Nana Mara, Rajkot, Gujarat 360005, India Lat 22.281603* Long 70.798827 10/11/24 01:18 PM GMT +05:30	Rajkot, Gujarat, Id. Yogidham Gurukui, Maj kli sear yana Mava, Rajkot, Gi yez Bog us, india. 2016/2016/2016/2016/2016/2016/2016/2016/

Registrar niva University

Atmiya University

Rajkot

Atmiya University, Rajkot-Gujarat-India

Page 92 of 98



NAAC – Cycle – 1		
AISHE:	U-0967	
Criterion 4	I & LR	

KI 4.1

Science Building	105	ICT enabled Classroom	Rajkot, Gujarat, India Topodem Guidal, Manuf Nagar, Nama Mara, Rajkot, Oldarat 300008, India Rev 2289607 Rev 128844 New 128844 New 128844 New 128844	Rajkot, Gujarat, India Yogidham Gurukul, Maruti Nagar, Nana Mava, Rajkot, Gujarat 360006, India Lung 20/266464 Lung 20/266469 Op/10/23 10:47 AM GMT +05:30
Science Building	106	ICT enabled Classroom	Rajkot, Gujarat, India Pagar, Rajarat, India Rajar, Rajarat, India Rajar, Rajarat, Rajar, Rana Mava, Rajart, Ordarat 260000, India Rajar, 201922-100, 100, 100, 100, 100, 100, 100, 100,	Rajkot, Gujarat, India Yogidham Gurukul, Maruti Nagar, Nana Mava, Rajkot, Gujarat 360005, India Lat 22.29158* Long 70.768812* Og/10/23 10:37 AM GMT +05:30





NAAC – Cycle – 1				
AISHE: U-0967				
Criterion 4 I & LR				
KI 4.1	M 4.1.1			

Science Building	107	ICT enabled Classroom	Rajkot, Gujarat, India Proposition Constant, Marcil Ragar, Hana Mara, Rajkot, Gujarat 360005, India Long 7/2 Preferent 18/11/24 01:24 PM GMT +06:30	Rajkot, Gujarat, India Yogidham Gurukul Cumpus, Kalawad Rd, Nandanavan Society, Maruti Nagar, Nana Mawa, Rajkot, Gujarat 360005, India Lat 22:91545* Long 70,768733* 09/10/23 10:40 AM GMT +05:30
Science Building	125	ICT enabled Classroom	Rajkot, Cujaret, India Tuttorial Room Rajkot, Cujaret, India Tuttorial Mandanana Boointy, Mandi Nagar, Rana Lag 2 2800000 Long 7, Neessy Lon	Rajkot, Gujarat, India Yogidham Gunukul Campus, Kalawad Rd, Nandanavan Society, Maruti Nagar, Nana Mava, Rajkot, Gujarat 360005, India Lat 22.2815° Long 70.768858° 09/10/23 10-58 AM GMT + 05-30





NAAC – Cycl	e – 1
AISHE: U-09	967

Criterion 4 I & LR

KI 4.1 M 4.1.1

Science Building	209	ICT enabled Classroom	Rajkot, Gujarat, India Yopidham Gundul, Maruti Nagar, Nana Mava, Rajkot, Gujarat 380005, India Lat 22.28797 Long 70.788908* 18/11/24 01:57 PM GMT + 05:30	Rajkot, Gujarat, India Atmiya College, 7G.JB+VV3, Kalawad Rd, Nandanavan Society, Maruti Nagar, Ram Park, Rajkot, Gujarat 360006, India Lang 70,960785 09/10/29 31107 AM GMT +06:30
Science Building	211	ICT enabled Classroom	Rajkot, Gujarat, India Vojidham Guruku, Maruti Nagar, Nana Mava, Rajkot, Gujarat Soools, India Lat 22.281748* Long 70.767042** 16/11/24 02:02 PM GMT +05:30	Rajkot, Gujarat, India 70.18-90W, Maruti Nagar, Nana Mava, Rejkot, Gujarat 360005, India Lui 22-20-20-20-20-20-20-20-20-20-20-20-20-2





NAAC – Cycle – 1				
AISHE: U-0967				
Criterion 4 I & LR				
KI 4.1	M 4.1.1			

Science Building	212	ICT enabled Classroom	Rejikot, Gujarat, India Yogidham Gundud, Manuti Nagar, Nana Mava, Rajkot, Gujarat Sociolos, India Lat 22.28182 Long 70.768633* 16/11/24 02:03 PM GMT +08:30	Rajkot, Gujarat, India Yogidham Gurukul Campus, Kalawad Rd, Nandanayan Society, Maruti Nagar, Nana Maya, Rajkot, Gujarat 360005, India Lat 22 281645* Long 70.766733* 09/10/23 10:40 AM GMT +05:30
Science Building	301	ICT enabled Classroom	Rajkot, Gujarat, India Yogidham Guruku Campus, Kalavad Rd, Nandanavan Society, Maruti Najar, Nama Mara, Rajkot, Gujarat 360005, India Lat 22.281408* Long 70.796814* Light 12.281408* Long 70.796814*	Rajkot, Gujarat, India Yogidham Gurukul, Maruti Nagar, Nana Mava, Rajkot, Cujarat 360005, India Lat 22.28164** Long 70.766746* OBJP0/23 11:09 AM GMT +05:30





NAAC – Cycle – 1			
AISHE: U-0967			
Criterion 4	I & LR		
KI 4.1	M 4.1.1		

Science Building	302	ICT enabled Classroom	CLASS ROOM:	
		Classicom	Rajkot, Gujarat, India Yogidham Gurukul Campus, Kalavad Rd, Nandanavan Society, Marrul Nagar, Nana Mava, Rajkot, Gujarat 380005, India Lat 22.2810/10-long 70.76848 16/11/24.0143 PM GMT +05:30	Rajkot, Gujarat, India 70.84FWP, Nandanavan Society, Maruti Nagar, Nana Mava, Rajkot, Gujarat 360005, India Lat 22.281315* Long 70.766428* 08/10/23 11111 AM GMT +05:30
Science Building	303	ICT enabled Classroom	Rajkof, Gujarat, India rojetima Guzuku, Maruh Rajar, Nana Mara, Rajkof, Gujarat 30005, India Laig 23-38-38-2 Laig 23-38-38-2 Laig 23-38-38-2 Laig 23-38-38-2	Rajkot, Gujarat, India Amilya College/Central School, 70,48-69Hd, Nandanavan Society, Vindavan Society, Nana Mara, Rajkot, Gujarat 36000s, India Lat 22,238(1).77 Google 10,7065837 09/10/23 11:13 AM GMT +05:30

7





NAAC – Cycle – 1 AISHE: U-0967		
Criterion 4	I & LR	
KI 4.1	M 4.1.1	

Science Building	304	ICT enabled Classroom	Rajkot, Gujarat, India Yogidham Guriut, Manul Nager, Nana Mara, Rajkot, Gujarat 300008, India Lat 23-28-35-2 Linky 37-368-36-3 Linky 37-368-36-3 Linky 37-368-36-3 Linky 37-368-36-3	Rajkot, Gujarat, India Yogilam Gurukul, Maruti Nagar, Nana Mava, Rajkot, Gujarat 360005, India Lat 22.281633 Long 70.766914* 24/05/24 08:52 AM GMT +05:30
Science Building	312	ICT enabled Classroom	Rajkot, Gujarat, India Yogidham Gundul, Mayuri Nagar, Nana Mava, Rajkot, Gtjarat 3000a, Mayarat, San Long 70.766815* 10/11/24 01:36 PM GMT + 09:30	Rajkot, Gujarat, India 70,8+90W, Maruti Nagar, Nana Mava, Rajkot, Gujarat 360005, India Lat 22.281242* Long 70.767102* 09/10/23 11:16 AM GMT +05:30

